Federal Highway Administration (FHWA) Transportation and Land Use Scenario Planning Workshop

Co-Sponsors and Hosts:

Washington Department of Transportation (WSDOT)
Southwest Washington Regional Transportation Council (RTC)

Vancouver, Washington April 28, 2011





Key Questions

- What is scenario planning?
- What are some benefits of scenario planning?
- How does FHWA support scenario planning?
- What are some examples of noteworthy scenario planning practices?





What is Scenario Planning?

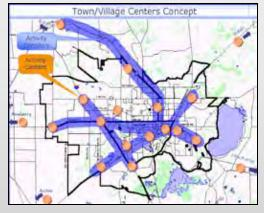
Scenario planning:

- Creates multiple plausible stories about what the future could be.
- Develops a common understanding of issues and driving forces of change that affect transportation.
- Helps assess and prepare for possible future conditions.















What is Scenario Planning?



- Integrates transportation and land use planning.
- Helps explain long-term consequences of today's decisions.
- Demonstrates how trade-offs can lead to desired futures.
- Actively engages stakeholders.
- Similar to visioning and alternatives analysis but:
 - Asks "what if...?"
 - Compares and assesses future likely land uses.
 - Examines interactions between multiple factors and trends.



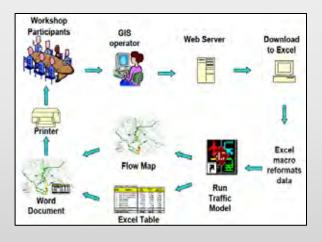


What are Some Benefits of Scenario Planning?

- Scenario planning can support:
 - Strategic transportation and land use decision-making.
 - Active stakeholder involvement.
 - Dialogue among members of the community.
 - Consensus building.











How Does FHWA Support Scenario Planning?

- Through the Scenario Planning Program FHWA:
 - Sponsors scenario planning workshops and webinars.
 - Provides guidance and assistance to agencies using scenario planning.
 - Collects and shares innovative practices and lessons learned through case studies and research.
 - Provides information on tools and resources.

FHWA Scenario Planning Program Website:

www.fhwa.dot.gov/Planning/scenplan/index.htm





FHWA Scenario Planning Initiatives

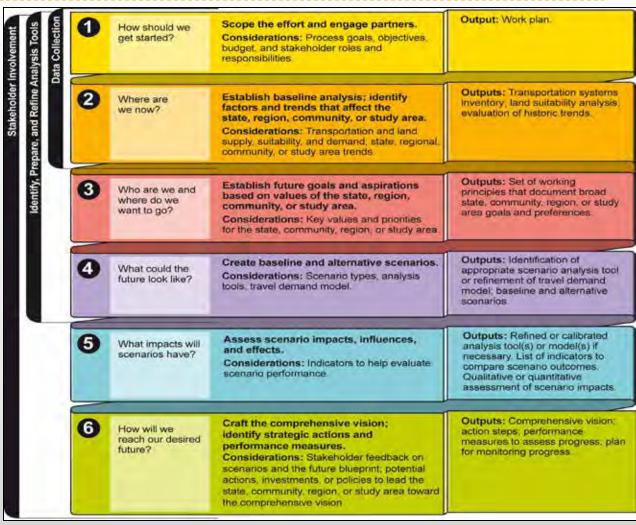
- Updated website.
 - New online application for scenario planning training.
 - Reports from recent workshops.
- New webinar series.
 - Two webinars planned per year.
 - Focused on a range of topics (e.g., getting started with scenario planning; analyzing and assessing scenarios).
- Scenario Planning Guidebook.
 - Suggested six-phase framework for scenario planning.
 - Presents key steps/considerations and examples for each phase.





Scenario Planning Guidebook













Perspectives from Three Examples of National Noteworthy Practices

- High-Growth Region: San Luis Obispo Council of Governments (California).
- Low-Growth Region: Binghamton Metropolitan Transportation Study (New York).
- Corridor Application: Jefferson Area Eastern Planning Initiative (Charlottesville, Virginia).







COMMUNITY 2050: Planning Tomorrow's Growth Today

Community residents envision the future





Interactive Polling

Ranked Summary Concepts

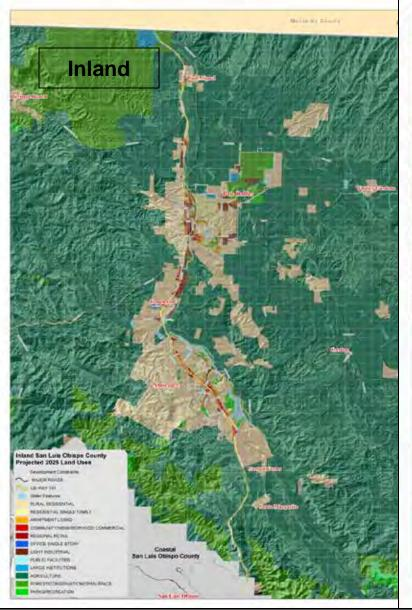
Evaluated Next Steps

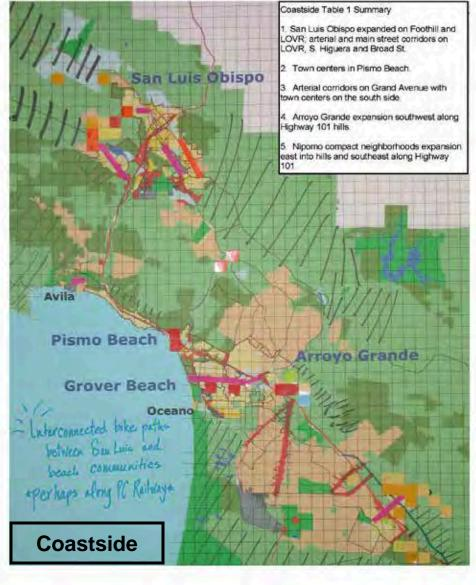






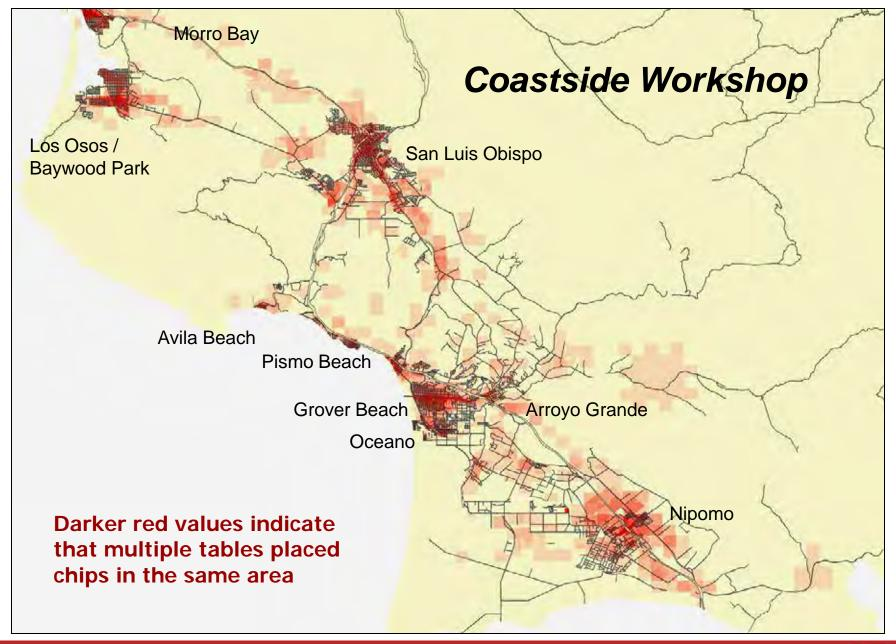






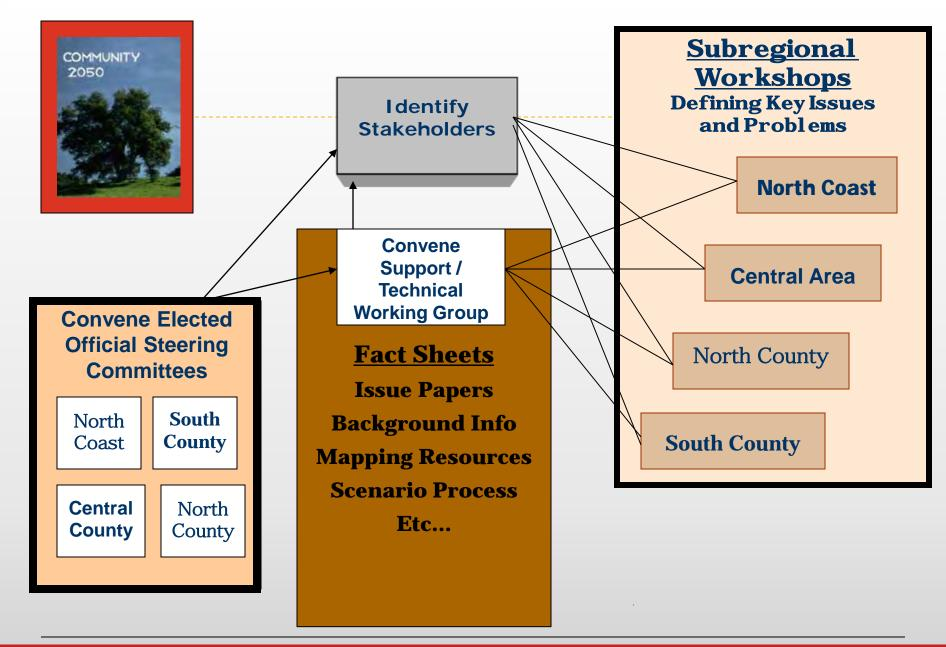
















Community 2050 Update



SLOCOG

Steve Devencenzi - Planning Director sdevencenzi@slocog.org 805-781-4662

Scenario Planning Peer Workshop

Monterey, California June 1, 2006





TRANSPORTATION TOMORROW:2030









BINGHAMTON METROPOLITAN TRANSPORTATION STUDY





Greater Binghamton

The region had a lot in place to make scenario planning feasible:

- Recent county plan for sustainable economic development.
- Beginnings of revitalization energy downtown.
- Transportation projects to help people understand the reality of BMTS' guiding principle:

INVESTMENT IN THE REGIONAL TRANSPORTATION
SYSTEM MUST BE USED TO HELP ACHIEVE
REGIONAL AND COMMUNITY DEVELOPMENT GOALS





Community Creates the Vision

Some of it is about land use:

- Revitalize central business districts.
- Carefully shape suburban growth.
- Develop new economic engines.
- Protect natural resources.





Community Creates the Vision

Some of it is about people:

- Attract young professionals.
- Retain mid-career families.
- Support senior population.

Some of it is about institutions:

- Leverage educational resources.
- Build strong partnerships.





Transportation Outcomes

- Rebuild urban "Main Streets" using the principles of placemaking and context sensitive solutions.
- Support Broome County's economic development plan, but commit to improving access to identified development sites only in the core.
- More information available at: http://www.fhwa.dot.gov/planning/scenplan/nyscenplanrpt.htm





Transportation Outcomes

- Focus on the rivers by completing the Binghamton Metropolitan Greenway System and other riverside projects.
- Safety focus: crash reduction through arterial safety audits; emphasize walkability and the special needs of elderly drivers and pedestrians.
- Transit focus: rationalize and enhance transit operations.











Thomas Jefferson Planning District



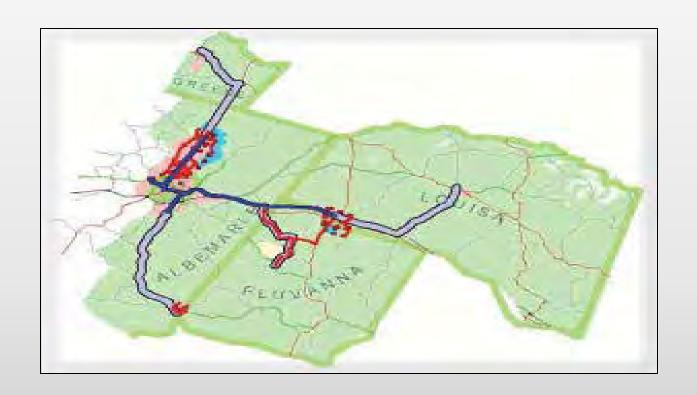
Map of Study Area





Sample Scenario Map

http://tjpdc.org/pdf/transportation/EPITechReport.pdf



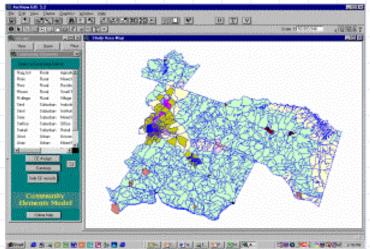




CorPlan Scenarios

Create inventory of existing/enhanced community elements (CE's)





Try alternative combinations of CE's to meet growth targets





For Additional Information

FHWA Scenario Planning website:

www.fhwa.dot.gov/Planning/scenplan/index.htm

Contacts:

- FHWA Headquarters
 - Ken Petty (202-366-6654 or <u>Kenneth.Petty@dot.gov</u>)
 - Fred Bowers (202-366-2374 or <u>Frederick.Bowers@dot.gov</u>)
 - Rae Keasler (202-366-0329 or Rae.Keasler@dot.gov)
- USDOT Volpe Center
 - Alisa Fine (617-494-2310 or <u>Alisa.Fine@dot.gov</u>)
- FHWA Resource Center
 - Brian Betlyon (410-962-0086 or <u>Brian.Betlyon@dot.gov</u>)
 - Jim Thorne (708-283-3538 or <u>Jim.Thorne@dot.gov</u>)



