# 2014 Human Services Transportation Plan for Clark, Skamania and Klickitat Counties

**Clark County** Skamania County **Klickitat County City of Vancouver City of Camas** City of Washougal City of Battle Ground **City of Ridgefield** City of La Center Town of Yacolt **City of Stevenson** City of North Bonneville City of White Salmon City of Bingen City of Goldendale C-TRAN Washington DOT Port of Vancouver Port of Camas-Washougal Port of Ridgefield Port of Skamania County Port of Klickitat Metro Oregon DOT 14th Legislative District 17th Legislative District 18th Legislative District 20<sup>th</sup> Legislative District 49th Legislative District

RC

Adopted: November 2014

# Southwest Washington Regional Transportation Council

Street Address 1300 Franklin Street Vancouver, WA 98660 Mailing Address P.O. Box 1366 Vancouver, WA 98666-1366

Phone: 360-397-6067

Fax: 360-397-6132

## http://www.rtc.wa.gov

Prepared by Southwest Washington Regional Transportation Council in cooperation with the Human Services Transportation Stakeholder Group.

## **Title VI Compliance**

The Southwest Washington Regional Transportation Council (RTC) assures that no person shall, on the grounds of race, color, national origin, or sex as provided by Title VI of the Civil Rights Act of 1964 and the Civil Rights Restoration Act of 1987 (P.L. 100.259), be excluded from participation in, be denied the benefits of, or be otherwise subjected to discrimination under any program or activity. RTC further assures that every effort will be made to ensure nondiscrimination in all of its programs and activities, whether or not those programs and activities are federally funded.

#### Americans with Disabilities Act (ADA) Information



Materials can be provided in alternative formats by contacting the Southwest Washington Regional Transportation Council (RTC) at 360-397-6067 or <u>info@rtc.wa.gov</u>.



## **STAFF REPORT/RESOLUTION**

То:	Southwest Washington Regional Transportation Council Board of Directors
FROM:	Matt Ransom, Executive Director MAR
DATE:	October 28, 2014
Subject:	2014 Human Services Transportation Plan for Clark, Skamania and Klickitat Counties and Consolidated Grant Project Ranking, Resolution 11-14-20

### AT A GLANCE - ACTION

The action requested is adoption of Resolution 11-14-20 to approve the 2014 update to RTC's Human Services Transportation Plan for Clark, Skamania and Klickitat Counties and ranking of special needs transportation projects from RTC's three-county Regional Transportation Planning Organization region. RTC's Human Services Transportation Plan is prepared every four years as a federal requirement and is required in Washington State as a condition for funding eligibility under the statewide competitive Consolidated Public Transportation Grant Program. The RTC Board had opportunity to review HSTP information and special transportation needs and provide input to staff at the September 2 meeting.

#### INTRODUCTION

The purpose of this Resolution is to provide information on the Human Services Transportation Plan update and to seek RTC Board action to approve the Plan update and the list of ranked special needs transportation projects from RTC's three-county Regional Transportation Planning Organization region. The Board's action will allow the ranked projects to be submitted to WSDOT for funding consideration through the 2015-2017 statewide competitive Consolidated Public Transportation Grant program. The Human Services Transportation Plan update is attached with this Resolution for review and a brief overview of the ranked projects is included within the Resolution.

In 2014, Southwest Washington Regional Transportation Council has been working with stakeholders and citizens to update the Coordinated Human Services Transportation Plan (HSTP) for Clark, Skamania, and Klickitat Counties. Federal and State transportation regulations require the development of a coordinated HSTP with an update at least every four years. The RTC Board adopted the region's first Human Services Transportation Plan for Clark, Skamania and Klickitat Counties in January 2007, with the most recent update in December 2010.

The purpose of the required plan is to provide a framework for the coordination of transportation services for aging adults, persons with disabilities, and individuals with economic disadvantages within the region. A coordinated plan for human services transportation can enhance transportation access, minimize duplication of services, and encourage the most cost-effective transportation possible. The Plan ensures that communities coordinate resources to provide transportation services through multiple funding programs. Development of the Human Services

SOUCHWESCH WASHINGTON REGIONAL TRANSPORTATION COUNCIL 1300 Franklin Street, Floor 4 P.O. Box 1366 Vancouver, Washington 98666-1366 360-397-6067 fax: 360-397-6132 http://www.rtc.wa.gov Transportation Plan brings together service providers, agencies that distribute funds, riders, and the community at-large to improve special needs transportation throughout the region.

At the September 2014 meeting, staff provided the Board with background information on the Human Services Transportation Plan including a summary of current services, unmet needs, challenges and potential strategies to address the needs. Since then, staff has continued to meet with stakeholders to complete the draft Plan and to evaluate and provide a draft ranking of the proposed transportation projects resulting from the Plan.

#### HUMAN SERVICES TRANSPORTATION PLAN AND FUNDING PROGRAMS

Development of an HSTP is a condition for receiving funding through WSDOT's statewide competitive Consolidated Public Transportation Grant program. The goals of the WSDOT Public Transportation Consolidated Grant Program are to address deficiencies in paratransit/special needs or rural public transportation, to provide a community benefit, to provide funding to special needs or rural public transportation where there is a demonstrated need and measureable benefit, to make community connections supporting a sustainable network of transportation services within and between communities, to establish opportunities for collaboration and financial partnerships and to coordinate services with other transportation providers and organizations in the area.

In addition to the availability of the statewide Consolidated funding program to help fund special transportation needs, C-TRAN receives a direct allocation of FTA Section 5310 funding for the enhanced mobility of seniors and persons with disabilities. This allocation currently amounts to about \$145,000 per year in federal funds. These federal funds require a 50% local match if used for operating services and a 20% local match when used for capital projects. These FTA 5310 funds provide for programs to serve the special needs of transit-dependent populations beyond traditional public transportation services and Americans with Disabilities Act (ADA) complementary paratransit services and must be supported by the Human Services Transportation Plan. These funds currently help to fund C-TRAN's Travel Trainer and Travel Ambassador programs.

### HUMAN SERVICES TRANSPORTATION PLAN: PLAN DEVELOPMENT

RTC followed the process required by Washington State's Agency Council on Coordinated Transportation (ACCT) in developing the Human Services Transportation Plan to meet state and federal requirements. For each of the three counties in RTC's region, the required Plan elements of stakeholder and public outreach, data, emergency management, a description of current transportation services, a listing of unmet special transportation service needs including technology, and potential strategies to meet these needs are all addressed in the HSTP update. RTC staff reviewed these Plan elements at the September 2, 2014 RTC Board meeting. They are fully addressed in the attached Human Services Transportation Plan.

### CONSOLIDATE GRANT PROJECT EVALUATION AND RANKING

One of the purposes of the HSTP is to support applications moving forward to seek statewide Consolidated Public Transportation Grant Program funding for projects to help fulfill transportation service needs identified in the HSTP. Local agencies and non-profits in Clark, Klickitat and Skamania counties developed project grant proposals to meet identified transportation needs in the HSTP and on October 23<sup>rd</sup> members of the Accessible Transportation Coalition Initiative (ATCI) met to conduct a preliminary ranking of project proposals to be submitted for statewide funding consideration. The October 23<sup>rd</sup> ATCI meeting participants included representatives of Southwest Washington Regional Transportation Council, The Human Services Council, Mt. Adams Transportation, Skamania County Senior Services, Mid-Columbia Economic Development District, Catholic Community Services, C-TRAN, Columbia United Providers, Washington State Department of Transportation, the Area Agency on Aging & Disabilities of Southwest Washington, Clark County Community Services and Clark County Public Health.

Project applications must be supported by the needs identified in the Human Services Transportation Plan (HSTP) update. An overview of the project evaluation and ranking process follows. Projects are evaluated using criteria that reflect the WSDOT Consolidated Grant Program goals, with the highest priority given to maintaining existing service. The evaluation criteria are listed below:

- *Address Deficiencies* Encourage communities to identify and address deficiencies in paratransit/special needs or rural public transportation.
- **Provide a Community Benefit** Assist local areas in determining community benefits and support for paratransit/special needs or rural public transportation.
- *Preservation or Enhancement* Provide funding to preserve or enhance paratransit/special needs or rural public transportation where there is a demonstrated need and measureable benefit.
- *Community Connections* Support a sustainable network of transportation services within and between communities.
- *Financial Partnerships* Establish opportunities for local jurisdictions, regional organizations, private sector agencies, state and federal governments, and tribal governments in Washington to work collaboratively. Ensure stakeholders have a voice in project development. Encourage appropriate cost sharing on projects.
- **Support Coordination** Local organizations are required to coordinate services with other transportation providers in their area, as well as other organizations potentially able to use or purchase the services.

#### PROJECT RANKING

The state's grant process requires each RTPO region to rank projects as A, B, C, or D priorities. The number of letter grades each region gets is determined by the population in each of the following categories: rural, people with disabilities, youth aged under 18, elderly aged over 65,

people living in poverty and veterans. Based on these populations, the RTC region, which includes Clark, Klickitat and Skamania counties, is allocated 5 As, 5 Bs, 4 Cs and unlimited D project rankings. The region's ranking counts for one third of the total possible points awarded as part of the state's competitive process. For example, the maximum points awarded to a project by the state will be 100 points and projects ranked by the region in the A, B, C, and D categories will receive additional percentile points as follows:

A = top 5 projects	(50 percentile points)
$\mathbf{B} =$ second 5 projects	(25 percentile points)
C = third 5 projects	(12 percentile points)
<b>D</b> = remaining projects	(0 percentile points)

In total, thirteen projects were evaluated by RTC and stakeholders from the three-county region, including three projects from the Human Services Council based in Clark County, three from Mt Adams Transportation based in Klickitat County, five from Skamania County Senior Services, one from Mid-Columbia Economic Development District and one from Catholic Community Services. The proposed projects cover service operations, vehicles to provide the transportation services, brokered transportation options, volunteer drivers, technology to aid dispatch and mobility management. At the October 23 ATCI meeting, stakeholders determined that all projects support transportation needs identified in the draft Human Services Transportation Plan update and recommended ranking of the thirteen projects. Please note that projects are not prioritized within each category of letter ranking.

#### Priority A (5 projects)

# A. Continue to provide Klickitat County with existing dial-a-ride and route deviated service

Mt. Adams Transportation is seeking funding to continue to operate essential dial-a-ride and route deviated services for the citizens of Klickitat County. Priority is given to seniors and persons with disabilities for life-sustaining service. The dial-a-ride service is provided Monday-Friday between 6 a.m. to 6 p.m., with extension made for some critical services. Route deviated service is provided between White Salmon and Hood River in part to support an employment center for the developmentally disabled in Odell, Oregon. There is no other public transportation service in Klickitat County. Additionally, volunteer drivers play an important role in providing transportation services in this region. *Grant request of \$929,775*.

#### A. Maintain Dial A Ride Program for Skamania County

Skamania County Senior Services is seeking funding to continue to operate existing diala-ride service Monday-Friday between 6 a.m. to 6 p.m. After hours service can be prearranged for necessary services, such as hospital discharges. Senior Services attempts to serve as many people as possible with limited funds prioritizing trips for seniors needing to get to medical appointments. In addition to the demand response services, trips to senior meal programs, shopping trips, and recreational trips are provided. *Grant request* of \$317,000.

#### A. Human Services Council's Reserve-A-Ride Program

The Human Services Council is seeking funding to continue to meet the demand for special needs transportation within Clark County to meet the unmet needs of some of the most vulnerable citizens. The Reserve-A-Ride Program prioritizes providing transportation to Clark County residents who are not eligible for other medical transportation programs so that they can get to life sustaining medical appointments such as dialysis, chemotherapy, and radiation treatments. While life sustaining medical trips remains the top priority of the program, the HSC would also like to offer transportation options for elderly, disabled, and low-income residents of Clark County to destinations such as grocery stores, nutrition sites, and other locations that assist people in remaining independent in their homes. *Grant request of \$350,000.* 

#### A. Human Services Council's Employment Transportation Program

The Human Services Council is seeking funding to continue to provide employment transportation services to assist low-income individuals who reside in Clark County. The program brokers transportation to help eligible people get to employment sites, job interviews, training services, education, childcare and other employment-related activities. *Grant request of \$484,000*.

# A. Maintain the existing route deviated service between Skamania County and Fisher's Landing Transit Center

Skamania County Senior Services is seeking funding to continue providing deviated service between Skamania and Clark Counties begun in 2003. The service has been very successful because there are only limited medical and nutritional resources available in Skamania County. This service provides trips along SR-14, between Carson and Vancouver. The round-trip service stops in Carson, Stevenson, North Bonneville, Skamania, the west end of Skamania County and Fisher's Landing Transit Center in Vancouver. Connections are available from Fisher's Landing Transit Center to all parts of the Portland/Vancouver metropolitan area. *Grant request of \$222,800*.

#### Priority B (5 projects)

### B. Gorge TransLink Alliance Mobility Management

The Mid-Columbia Economic Development District (MCEDD) Mobility Manager will continue to seek ways to provide communities with better access to healthcare, employment, training, shopping, social services and other needs crucial to quality of life. The Gorge TransLink Alliance is a coalition of partners in the Mid-Columbia region including Klickitat and Skamania Counties in Washington State and Hood River, Wasco, and Sherman Counties in Oregon. The Mobility Manager would further support identification and implementation of strategies enabling coordination of services between multiple transportation providers, such as shared training opportunities, planning assistance, regional and individualized marketing campaigns to transportation-deficient populations, support to county providers seeking to implement scheduling/dispatch software, promote commute options programs to employers in the region, administer ridesharing networks, and pursue resource needs to benefit Gorge TransLink providers and the regional public transportation system. *Grant request of \$50,000*.

### B. Information Technology Architecture Project for Skamania County

The project would maximize efficiencies by use of ITS technology for computer assisted scheduling and dispatch, automatic vehicle location, a mobile data terminal for drivers, onboard access to maps for drivers, online ride requests, electronic fare system and backup cameras for each vehicle. *Grant request of \$78,624*.

### B. Replace two Skamania County Vehicles for Dial A Ride

Skamania County Senior Services is requesting funding to replace two ADA minivan vehicles used for dial-a-ride service. The existing vehicles needing to be replaced have high mileage with decreasing reliability and increasing maintenance costs. *Grant request of \$80,000.* 

#### B. Replace two Aging ADA Minibuses

Mt. Adams Transportation is requesting funding to replace two aging ADA minibuses to provide safe, reliable and efficient transportation services. Minibuses are needed to transport clients with bariatric medical conditions and larger assistive devices who need to get to specialist medical appointments not available in Klickitat County. *Grant request of \$112,000*.

#### B. Clark County Volunteer Transportation

Catholic Community Services is requesting funding to expand their current volunteer transportation service due to growing community demand. Funding would allow for increased staff hours to provide a Volunteer Driver Intake Specialist. Volunteer driver programs meet a community need by matching willing, qualified drivers with individuals requiring service requests which cannot be met by more traditional fixed route and demand-response providers. CCS works closely with non-profit agencies and medical institutions to match clients to drivers. *Grant request of \$117,461*.

Priority C (up to 4 projects)

#### C. Maintain Computer Dispatching Software Subscription/Server Hosting

Klickitat County Senior Services/Mt. Adams transportation is requesting funding to maintain its existing dispatch software subscription and server hosting to allow for continued efficiencies of dispatching. *Grant request of \$11,520*.

#### C. Human Services Council's Mobility Management Project

The Human Services Council is requesting funding to support a Mobility Management position to continue the work began by an AmeriCorps Vista worker on identifying veterans and special needs transportation barriers, outreach and information sharing about transportation resources, development of solutions, research, analysis and development of a One-Call/One-Click Transportation Resource Center, and identifying formal and information transportation resources to meet the transportation needs of at-risk populations in Cark County. The Mobility Manager would focus on identifying community transportation options and work with local transit, human service transportation providers, and community partners to coordinate transportation solutions. *Grant request of \$162,000.* 

#### C. Trout Lake Transportation Volunteer Coordination

The Trout Lake community is requesting funding for a Volunteer Coordinator to coordinate volunteer drivers to help seniors and the disabled get to social and personal services appointments to prevent social isolation. *Grant request of \$8,000.* 

Once projects are submitted to the state, they will be evaluated using a forced pairs process where every project is compared to every other project. The regional ranking will be an important determinant in this competitive funding process.

#### POLICY IMPLICATION

Publication of a Human Services Transportation Plan for the region was first required by the federal transportation act, SAFETEA-LU and continues to be a requirement of today's federal transportation act, MAP-21. The HSTP provides a framework for identifying projects that can help meet the special transportation needs of those who cannot drive themselves including the aged, people with disabilities, rural residents, youth, veterans and low income workers. The 2014 HSTP update was developed with extensive stakeholder and public outreach efforts, through meetings of the Accessible Transportation Coalition Initiative (ATCI) in the region since 2011 and with overview by the Regional Transportation Advisory Committee (RTAC) in Clark County and the Skamania and Klickitat Transportation Policy Committees. The draft HSTP update has been available on RTC's website for a 30-day public comment period since September 30. RTC Board action to adopt the HSTP update and project ranking will allow projects to be forwarded to WSDOT for statewide competitive funding consideration.

#### **BUDGET IMPLICATION**

Adoption of the HSTP and ranking of projects to be submitted for WSDOT Consolidated Public Transportation funding has no impact on RTC's 2015 budget. The HSTP update supports the project grant application requests from local human service transportation providers.

#### **ACTION REQUESTED**

Adoption of Resolution 11-14-20, "2014 Human Services Transportation Plan for Clark, Skamania and Klickitat Counties and Consolidated Grant Project Ranking".

ADOPTED this <u>4th</u> day of <u>November</u> 2014,

by the Southwest Washington Regional Transportation Council.

SOUTHWEST WASHINGTON REGIONAL TRANSPORTATION COUNCIL

ich Bentime

Jack Burkman Chair of the Board

Attachment

ATTEST:

MAR

Matt Ransom Executive Director

20141104RTCB\_Resol111420\_HSTP.docx

# **Table of Contents**

Chapter 1: Introduction	1
Planning Area	2
Region Wide Data	2
2010 Demographics	3
2010-2035 Demographics	3
Funding Programs	4
Regional Projects Evaluation and Ranking	5
State Requirements	5
Project Evaluation and Ranking	5
Outline of HSTP Chapters	6
Chapter 2: Clark County	7
Introduction	7
Stakeholders & Public Participation	10
Stakeholders and Public Forums	12
Survey of Transportation Needs: Human Services Council	12
Accessible Transportation Coalition Initiative	13
Regional Transportation Advisory Committee	13
Emergency Management	14
Data and Information	14
Population: Density, Incorporated and Unincorporated Populations	15
Clark County's Elderly Population	17
Clark County's Young Population	
Population below Poverty	19
Households with No Vehicle	21
Persons with Disability	21
Veterans	22
Common Trip Origins	22
Major Trip Destinations	22
Existing Transportation Services	27
Description of Providers	27
Planned Future Transportation Services in the Region	35
Needs Gaps and Analysis	36
Technology	42
Coordinated Approach to a Regional Challenge	43
Strategies to Address Regional Needs	44

Chapter 3: Skamania and Klickitat Counties	47
Stakeholders & Public Involvement	48
Stakeholders and Public Forums	50
Human Services Council Survey	51
Skamania Klickitat Community Network	51
Skamania and Klickitat County Transportation Policy Committee	51
Emergency Management	51
Data and Information	52
Population Density	52
Elderly Population	53
Population below Poverty	54
Households with No Vehicle	55
Persons with Disability	56
Common Origins	56
Major Destinations	56
Existing Transportation Services	58
Description of Providers	59
Accomplishments	61
Planned Future Transportation Services in the Region	62
Needs Gaps and Analysis	62
Technology	64
Coordinated Approach to a Regional Challenge	65
Strategies to Address Regional Needs	65
Appendices	71
Appendix A Stakeholder and Public Outreach	73
Stakeholder Outreach	
Meeting Summaries	
Press Releases	
RTC Website	
Appendix B Surveys	Q1
Human Services Council Survey –Clark County	
Human Services Council Survey –Clark County	
Human Services Council Survey –Skamania County Human Services Council Survey –Klickitat County	
Free Clinic of Southwest Washington Surveys	
Appendix C Plan Comments	91

# List of Figures

2
3
9
20
29
68
69

# List of Tables

Table 1: 2010 Three-County Demographic Data	3
Table 2: Population Density of Clark County and Cities: 2010	15
Table 3: Forecast Growth in the Aging Population of Clark County, 2010 to 2030	17
Table 4: Elderly Population in Clark County and Cities, Aged 65+	17
Table 5: Elderly Population in Clark County and Cities, Aged 85+	18
Table 6: Youth Population in Clark County and Cities, Aged 19 and Under	18
Table 7: Population Living in Poverty	19
Table 8: Households with no Vehicle	21
Table 9: Percentage of 2012 Population Aged 5+ with Disability Characteristics, Clark County	21
Table 10: Population with Veterans Status (from ACS 5 Year	22
Table 11: C-VAN Service and Hours	31
Table 12: Skamania County Population Density	53
Table 13: Klickitat County Population Density	53
Table 14: Skamania County Elderly Population	53
Table 15: Klickitat County Elderly Population	53
Table 16: Forecast Growth in the Aging Population of Skamania County, 2010 to 2030	54
Table 17: Forecast Growth in the aging population of Klickitat County, 2010 to 20130	54
Table 18: Skamania County Population below Poverty	55
Table 19: Klickitat County Population below Poverty	55
Table 20: Skamania County Household with no Vehicle	55
Table 21: Klickitat County Household with no Vehicle	55
Table 22: Skamania County Persons with Disability	56
Table 23: Klickitat County Persons with Disability	56

# **Chapter 1: Introduction**

The Human Services Transportation Plan for Southwest Washington Regional Transportation Council has been developed in response to federal and state requirements. These requirements necessitate the development of a locally developed coordinated human service transportation plan, in order to obtain certain federal and state funds. The plan must be developed through a public process that includes representatives from transportation and human service providers and participation by the public.

The purpose of the required plan is to provide a framework for the coordination of transportation services for aging adults, persons with disabilities, and individuals with economic disadvantages within the region. These provisions ensure that communities coordinate transportation resources provided through multiple funding programs. A coordinated plan for human services transportation enhances transportation access, minimizes duplication of services, and encourages the most cost-effective transportation possible.

This Plan, which updates the 2010 Human Services Transportation Plan, will provide a structure for the development of projects that will address the transportation needs of the targeted populations by improving coordination between the many transportation stakeholders. The Plan is intended to improve the effectiveness and efficiency of transportation services provided in the area by reducing service duplications, identifying and addressing service gaps, extending the range of services available throughout the area, maximizing interagency cooperation, and prioritizing future investment strategies.

The Human Services Transportation Plan brings together service providers, transportation funders, riders, and the community at-large to improve special needs transportation throughout the region.

## **Planning Area**

Southwest Washington Regional Transportation Council (RTC) is the Metropolitan Planning Organization (MPO) for the Clark County, Washington, portion of the larger Portland-Vancouver urbanized area. RTC is also the state-designated Regional Transportation Planning Organization (RTPO) for the region consisting of Clark County, Skamania County, and Klickitat County. As a bi-state region that borders the state of Oregon, the region has its own set of transportation issues and challenges.

#### Figure 1: Planning Area



# **Region Wide Data**

A required element of the Human Service Transportation Plan is to identify the transportation needs of the target population groups: individuals with disabilities, older adults, and persons with low incomes. This is accomplished by making observations of the population groups that are evident from a demographic analysis. This section is intended to provide a quick look at some of the three-county area population groups. More detailed information is provided in the individual chapters.

### **2010** Demographics

County	2010 Population	2010 Population 65+	2010 Population w/Disability	Household with no Vehicle	Persons below Poverty Level
Clark County	425,363	48,710 <i>11.5%</i>	51,918 <i>12.2%</i>	7,708 <i>5.0%</i>	53,376 <i>12.6%</i>
Skamania County	11,066	1,596 <i>14.4%</i>	1,613 <i>14.7%</i>	180 <i>4.1%</i>	1,357 <i>12.4%</i>
Klickitat County	20,318	3,625 1 <i>7.8%</i>	3,744 18.4%	282 3.0%	3,865 19.1%

#### Table 1: 2010 Three-County Demographic Data

Of the 3 counties, Klickitat County has the highest percentage of population 65 (at 17.8% of its population according to the State's OFM) and has the highest number with disabilities (at 18.4% according to the US Census) and highest percentage of persons below the poverty level (at 19.1% according to the US Census).

### 2010-2035 Demographics

131.016

2010

500

400

300

200

100

0





In the 3-county region, the 65 and over age population will increase from around 53,931 to over 127,000 or from 11.8% of the population to almost 25.5% between 2010 and 2035.

152.156

2035

0-19

# **Funding Programs**

The region must have a Human Services Transportation Plan in place before transportation and non-profit agencies can apply for funding through Washington State Department of Transportation's statewide competitive Consolidated Public Transportation Grant program. Applicants for the grant program are required to participate in the Human Services Transportation Plan development process led by the local Regional Transportation Planning Organization. Southwest Washington Regional Transportation Council (RTC) serves as the Regional Transportation Planning Organization for the three county region of Clark, Skamania, and Klickitat. Development of the Human Services Transportation Plan is coordinated through stakeholder groups and public meetings in each county.

From the needs identified in the Human Services Transportation Plan, human service transportation provider's work with RTC to develop projects and to prioritize these projects before submitting application to the Washington State Department of Transportation for funding consideration through the state's consolidated grant program.

The Consolidated Grant program combines applications for both state and federal public transportation grants to support public transportation programs. These grant programs include:

- Federal Transit Administration Programs
- FTA Section 5310 Enhanced Mobility of Seniors and Individuals with Disabilities
- FTA Section 5311 Rural Transit
- State Rural Mobility Competitive
- State Paratransit/Special Needs Competitive for non-profit agencies

Within the Clark County urban area, C-TRAN is the designated recipient of FTA Section 5310 funds granted to Transportation Management Areas. This funding allocation is a new provision under the federal transportation Act, MAP-21, Moving Ahead for Progress in the 21st Century. The Human Services Transportation Plan update will help to identify and support project applications for this new funding allocation. C-TRAN is to work with other transportation agencies and non-profits to decide on use of the Section 5310 funds.

# **Regional Projects Evaluation and Ranking**

#### **State Requirements**

The state's grant process requires each RTPO region to rank projects as A, B, C, or D priorities. The number of letter grades each region gets is determined by WSDOT based on the population and percentage of population in each of the following categories: rural population, people with disabilities, youth, elderly, people with low income, and veterans. Based on these populations, the RTC region, which includes Clark, Skamania, and Klickitat counties, is able to submit projects.

In 2014, the region is able to submit 5 As, 5 Bs, 4 Cs, and unlimited Ds. The region's ranking counts for one third of the total possible points awarded as part of the state's competitive process. For example, the maximum points awarded to a project by the state will be 100 points and projects ranked by the region in the A, B, C, and D categories will receive additional percentile points as follows:

•	A = top 5 projects	(50 percentile points)
٠	B = second 5 projects	(25 percentile points)
٠	C = third 4 projects	(12 percentile points)
٠	D = remaining projects	(0 percentile points)

#### **Project Evaluation and Ranking**

Local transportation and non-profit agencies in Clark, Skamania, and Klickitat Counties develop Consolidated Grant Program project proposals to meet the transportation needs identified in the Human Services Transportation Plan.

Regional partners meet with RTC staff to evaluate and rank project proposals. The recommendation from regional partners is then taken to the RTC Board of Directors for adoption of the ranked projects, prior to submittal of Consolidated Grants by individual partner agencies.

Projects are evaluated using criteria that reflect the WSDOT Consolidated Grant Program Goals, with the highest priority given to maintaining existing service. The evaluation criteria include:

- Address Deficiencies Encourage communities to identify and address deficiencies in paratransit/special needs or rural public transportation.
- Provide a Community Benefit Assist local areas in determining community benefits and support for paratransit/special needs or rural public transportation.
- Preservation or Enhancement Provide funding to preserve or enhance paratransit/special needs or rural public transportation where there is a demonstrated need and measureable benefit.
- Community Connections Support a sustainable network of transportation services within and between communities.
- Financial Partnerships Establish opportunities for local jurisdictions, regional organization, private sector agencies, state and federal governments, and tribal governments in Washington to work collaboratively. Ensure stakeholders have a voice in project development. Encourage appropriate cost sharing on projects.
- Support Coordination Local organizations are required to coordinate services with other transportation providers in their area, as well as other organizations potentially able to use or purchase the services.

## **Outline of HSTP Chapters**

- Chapter 1: Introduction. The HSTP is introduced and the planning area, general demographic data, funding programs, and regional project prioritization process are described.
- Chapter 2: Clark County. Clark County's outreach effort, regional data, existing services, and needs are discussed. Strategies for addressing the needs of the targeted populations are identified.
- Chapter 3: Skamania and Klickitat Counties. The outreach effort, regional data, existing services, and needs for Skamania and Klickitat Counties are discussed. Strategies for addressing the needs of the targeted populations are identified.
- Appendices: The appendices provide supplemental information to support the stakeholder and public outreach efforts, survey data within the region, and comments received on the draft HSTP.

# Chapter 2: Clark County

## Introduction

Individuals or families with special transportation needs may have difficulty getting around their community. For many people, receiving human services transportation assistance is not a choice but a necessity. Due to their disability, low-income status, or age, individuals may not have access to private automobiles. Without ready access to transportation, simple daily activities become a challenge. Meeting the transportation needs of seniors, those with disabilities, or low-income status will require a variety of strategies including some innovative solutions. Limited funding opportunities requires that consideration be given to sustaining existing services as well as consideration of new solutions that can maximize the efficiency of, and augment existing resources, where possible. These strategies must take into consideration the special challenges of these targeted groups.

#### **Clark County**

Clark County is located in southwest Washington State and is part of the Portland-Vancouver metropolitan region (see Figure 3, showing location map for Clark County). The county is compact, measuring approximately 25 miles across in either direction and has an area of 405,760 acres (627 square miles). Clark County is bordered by Cowlitz County to its north, Skamania County to the east and the Columbia river forms its south and west boundaries. South of the Columbia river is Portland, Oregon. Clark County ranks 5<sup>th</sup> among Washington State's 39 counties and has seen significant growth in recent years. Between 1980 and 2010 the population of the county increased by 127% from 192,227 to 435,600. The city of Vancouver is the County's major city with a population of 165,500 in 2010. Other cities in Clark County include Camas (2010 population 17,210) and Washougal (2010 population 14,050) in east county and Battle Ground (2010 population 17,400), Ridgefield (2010 population 4,370) and La Center (2010 population 2,575) in north county. These cities have all experienced rapid growth in recent years. 49% of Clark County's population live in unincorporated areas of the County.

Clark County has urban, suburban and rural areas. It has grown as an employment base in recent years, has two major hospitals and two higher education institutions with Clark College located near downtown Vancouver and Washington State University-Vancouver located in the Salmon Creek area. Nevertheless, Clark County residents often have to travel to Portland, Oregon for employment and services. Almost a third of Clark County employed residents travel to work in Oregon each day and County residents often travel to Oregon for medical needs.



# **Stakeholders & Public Participation**

Stakeholder and public participation is the key to successful Human Services Transportation Planning. Engaging the appropriate organizations and individuals in planning efforts is critical to identifying the needs of the target population, the needs of the community and region, identifying formal and informal transportation services available, and identifying solutions to fill transportation gaps. The Stakeholder and Public Involvement process included the following activities:

- Identification of stakeholders
- Communication with stakeholders through e-mail and telephone
- Co-host Accessible Transportation Coalition Initiative (ATCI) stakeholder meetings, working in close collaboration with Human Services Council and C-TRAN to convene these regular meetings
- Conduct a public survey of special transportation needs
- Make presentations on the Human Services Transportation Plan update at meetings where special needs clients meet such as the Clark County Commission on Aging, C-TRAN's ADA Task Force and C-TRAN's Citizens Advisory Committee.
- Clark County Regional Transportation Advisory Committee meetings
- Providing briefings on the Human Services Transportation Plan update to the RTC Board at monthly meetings which are broadcast to a wider audience on cable television and meeting recordings are available online.
- Provide information on the HSTP on RTC's updated website at http://www.rtc.wa.gov/programs/hstp/

The HSTP's Appendix A will include supplemental information on stakeholder and public outreach.

#### **Stakeholder Coordination Checklist**

At the outset of the Human Services Transportation Plan update process, the following agencies and institutions were contacted by e-mail or telephone and were invited to participate in the development process.

ARC of Clark County

- Area Agency on Aging and Disabilities of Southwest Washington (AADWS)
- Battle Ground School District
- Big Brothers Big Sisters
- Camas School District
- Catholic Community Services Volunteer Chore Services
- City of Battle Ground
- City of Camas
- City of La Center
- City of Vancouver
- City of Washougal
- Clark College
- Clark County Community Services
- Clark County Corrections
- Clark County Public Health
- Clark Regional Emergency Services Agency (CRESA)
- Columbia River Mental Health Services
- Council for the Homeless (Clark County)
- Cowlitz Indian Tribe
- C-TRAN
- CVAB: Consumer Voices are Born (mental health recovery)
- C-VAN
- DCS Division of Child Support
- Department of Social and Health Services
- Educational Service District (ESD) 112 Child Care Resource & Referral
- Educational Service District (ESD) 112 Pupil Transportation
- Employers Overload
- Evergreen Public Schools
- Fort Vancouver Library
- Free Clinic of SW Washington
- Golden Chariot
- Goodwill Industries Vancouver
- Greater Vancouver Chamber of Commerce
- Human Services Council (HSC)
- Innovative Services
- Innovative Services NW Adult Day Health Center
- Kaiser Permanente
- Loaves and Fishes
- Mercy 1 Transportation
- Metropolitan Family Service
- Mid-Columbia Economic Development District

- Partners in Careers
- Peace Health
- Ride Connection
- Sea Mar Community Health
- Share House (serving the hungry and homeless)
- Vancouver Cab
- Vancouver Housing Authority
- Vancouver Public Schools
- Washington Council of the Blind
- Washington State Association of the Deaf
- Washington State Department of Transportation
- Washington State University-Vancouver

### **Stakeholders and Public Forums**

Stakeholders were identified and were invited to participate at the convening of the Accessible Transportation Coalition Initiative (ATCI) in the region in October 2011 and were re-contacted at the outset of the 2014 HSTP update process in January 2014. Invitations were extended either by e-mail or by a telephone call from staff of Southwest Washington Regional Transportation Council (RTC), C-TRAN or the Human Services Council. As part of the Human Services Transportation Plan development, over 60 agencies and organizations were contacted and invited to participate in the ATCI stakeholder meetings or provide comments. In addition, stakeholders and citizens were invited to participate in several forums through The Columbian local newspaper, through CVTV and on RTC's website.

An Open House was held at the Downtown Vancouver Community Library on September 8, 2014 when comments on the region's Regional Transportation Plan, Transportation Improvement Program and Human Services Transportation Plan updates were solicited. Over 40 citizens participated in the outreach event. At the Open House, there was opportunity for participants to discuss current services, additional needs, and ideas for improving current services.

### Survey of Transportation Needs: Human Services Council

In 2014, the Human Services Council conducted a transportation needs assessment across counties in Southwest Washington, including Clark County. The survey provides information on transportation challenges experienced by residents in the region. Both printed and online versions of the survey were made available. As of the end of July 2014, over 260 Clark County residents had completed the survey. Survey responses provided insight into transportation needs and will help service providers in determining how to best meet those needs.

#### **Accessible Transportation Coalition Initiative**

Since the October 2011 Easter Seals initiative, which created the Accessible Transportation Coalition Initiative (ATCI) in the Southwest Washington region, regular meeting of ATCI have continued. In the past two years, ATCI meetings have convened special transportation needs stakeholders to discuss issues such as how Geographic Information Systems (GIS) can aid human service transportation planning, the work of the Human Services Council's VISTA staff member on mobility management activities and research into the potential for a 1-Call/1-Click Transportation Resource Center in the region, formal and informal transportation resources, a special transportation needs survey conducted across RTC's 3 counties, updates on the Clark County Commission on Aging's transportation issues, WSDOT's statewide Human Services Transportation Plan, update on the work of C-TRAN's ADA Task Force, project updates from Ride Connections and volunteer driver recruitment efforts, and, over the past year, meetings have focused on the process and timeline for the 2014 HSTP update, public meetings and community outreach to support the HSTP's development, special transportation needs such as a community vanpool, and potential project applications for the Consolidated Public Transportation grant program and C-TRAN FTA 5310 funds. Over the past year, ATCI meetings were held on September 27, October 10, and December 10, 2013 and January 9, March 24, April 24, May 15, June 24, August 11, and October 23, 2014.

Meetings of the ATCI provide an opportunity for public agencies, transit, social services, non-profit organizations, and individuals to meet and coordinate special transportation service needs and provision within Clark County and the larger Southwest region. Following adoption of the HSTP update, the ATCI will continue to meet regularly to engage stakeholders and individuals with an interest in ensuring special transportation needs are met in the region.

#### **Regional Transportation Advisory Committee**

The development of the HSTP was also discussed at meetings of the Regional Transportation Advisory Committee in Clark County. Participants on RTAC include Washington State Department of Transportation, Clark County, the cities of Clark County, Ports, Oregon Department of Transportation, and Metro. As a member of RTAC, the Human Services Council represents those with special transportation needs. The Transportation Policy Committee is scheduled to recommend adoption of the draft Human Services Transportation Plan at the October 2014 meeting, with the RTC Board scheduled to take action to adopt the HSTP update at the November 2014 Board meeting.

## **Emergency Management**

C-TRAN and the Human Services Council currently work with Clark Regional Emergency Services Agency (CRESA) to plan for disaster and emergency preparedness. There are agreements in place between C-TRAN and CRESA as well as the Educational Service District 112 (ESD 112) and CRESA for use of equipment and staff in case of an emergency. However, there is need for constant plan refinement and practice to make sure of adequate preparation for various types of emergencies and evacuations. A staff member of the Human Services Council has attended FEMA and other trainings on emergency scenarios to consider the needs of the most vulnerable and special needs populations in the event of emergency.

As part of the agreement, C-TRAN bus drivers would be expected to provide evacuation services in C-TRAN, C-VAN and ESD112 vehicles. Recent discussions have focused on the needs of these bus drivers to ensure their families are taken care of while they might be out ensuring the safety and evacuation of those with special needs.

# **Data and Information**

This section documents the numbers of people with the potential for having special transportation needs. These populations include individuals with disabilities, older adults, young people, persons with low incomes and rural populations. The section includes a series of maps showing the location of populations, as well as common travel origins and destinations. People with special transportation needs are defined in RCW 47.06B as people "including their personal attendants, who because of physical or mental disability, income status, or age are unable to transport themselves or purchase transportation."

The source of the data used in the demographic analysis is the US Census, American Community Survey and Washington Office of Financial Management (OFM). The American Community Survey data can be one year results or five year results with the source cited below each table. Census data provided in this section include total population, population density, population aged 65 years and over and aged 85 and over, forecast growth in the aging population, population aged 19 and younger, disability status for aged 5 and over, numbers living below the poverty level, households with no vehicle and number of veterans. Data is provided for Clark County, and where available, the cities in Clark County.

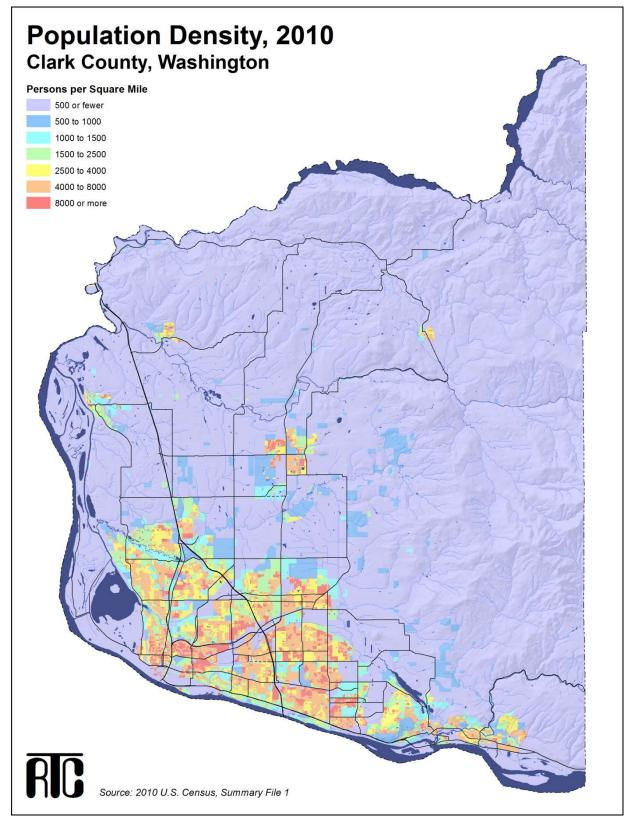
# Population: Density, Incorporated and Unincorporated Populations

Clark County has grown rapidly over the past two decades. In census year 2000, Clark County's population was 345,238. In 2010, Clark County's population had grown to 425,363 and in 2014 has reached an estimated 442,800 with 232,660 living in incorporated Clark County and another 210, 140 in the unincorporated areas of the County. Figure 4 shows the density of population in Clark County in 2010.

Table 2 shows the 2010 population densities for Clark County and cities within the County.

	Population	
Location	2010	Pop/Sq. mile
Clark County	425,363	676.2
Vancouver	161,791	3,482.6
Camas	19,355	1,435.0
Battle Ground	17,571	2,454.4
Washougal	14,095	2,600.2
Ridgefield	4,763	672.9
La Center	2,800	2,205.4
Yacolt	1,566	<b>3,131.5</b> U.S Census, 2010, SF1

Table 2: Population Density of Clark County and Cities: 2010



#### **Clark County's Elderly Population**

Clark County's population continues to grow as does its aging population. Table 3 below provides Washington Office of Financial Management's forecast of Clark County's population and growth in its aged population. While the total population is forecast to grow by 26.2% between 2010 and 2030, the population aged 65 and over is forecast to grow by 118.4%, from 48,710 or 11.5% of the County's population in 2010 to 106,363 or 19.8% of the population by 2030. There is also a growing population aged 85 years. Those aged 85 and over are forecast to grow by 106.2% between 2010 and 2030, from 6,408 to 13,213. Those aged 85 and over are often frail and need help in reaching services they need.

Table 4 shows the 2010 population aged 65 and over for counties and incorporated cities in Clark County and Table 5 shows the 2010 population aged 85 and over. The aged population is distributed throughout the County with data suggesting the largest percentages are located in unincorporated Clark County. The city with the highest percentage aged 65 and over is Washougal with 10.1% and Vancouver has the highest percentage aged 85 and over.

Clark County	201	LO	202	20	2030	D
<b>Total Population</b>	425,363	100%	477,884	100%	536,717	100%
65+ Years	48,710	11.5%	76,033	15.9%	106,363	19.8%
85+ Years	6,408	1.5%	8,194	1.7%	13,213	2.5%
		*** * *			. (0.0.1.0.(.)]	1 4 4 4 5 6145

Table 3: Forecast Growth in the Aging Population of Clark County, 2010 to 2030

*Washington State Office of Financial Management/2012 (through AAADSW)* 

Location	Population 2010	2010 Population Aged 65+	Percentage of Total Population
<b>Clark County</b>	425,363	48,710	11.5%
Vancouver	161,791	8,453	5.2%
Camas	19,355	1,693	8.7%
<b>Battle Ground</b>	17,571	1,388	7.9%
Washougal	14,095	1,424	10.1%
Ridgefield	4,763	367	7.7%
La Center	2,800	262	9.4%
Yacolt	1,566	78	5.0% U.S Census, 2010

#### Table 4: Elderly Population in Clark County and Cities, Aged 65+

Location	Population 2010	2010 Population Aged 85+	Percentage of Total Population
Clark County	425,363	6,408	1.5%
Vancouver	161,791	3,092	1.9%
Camas	19,355	176	0.9%
Battle Ground	17,571	192	1.1%
Washougal	14,095	179	1.3%
Ridgefield	4,763	59	1.2%
La Center	2,800	11	0.4%
Yacolt	1,566	8	<b>0.5%</b> U.S Census, 2010

Table 5: Elderly Population in Clark County and Cities, Aged 85-	Table 5: Elder	y Population	in Clark Count	v and Cities	, Aged 85+
--	----------------	--------------	----------------	--------------	------------

## **Clark County's Young Population**

In this report, the number of young is also of interest because the young are not able to drive themselves. Table 6 shows 2010 population numbers aged 19 and under for Clark County and its cities. The largest percentage aged 19 and under reside in Yacolt where 42.1% of its population is aged 19 and under. Among Clark County's cities, the City of Vancouver has the largest number aged 19 and under with 42,815 young residents.

#### Table 6: Youth Population in Clark County and Cities, Aged 19 and Under

	Population	2010 Population Aged 19 and	Percentage of Total
Location	2010	Under	Population
<b>Clark County</b>	425,363	123,429	29.0%
Vancouver	161,791	42,815	26.5%
Camas	19,355	6,464	33.4%
Battle Ground	17,571	6,577	37.4%
Washougal	14,095	4,155	29.5%
Ridgefield	4,763	1,690	35.5%
La Center	2,800	918	32.8%
Yacolt	1,566	660	<b>42.1%</b> U.S Census, 2010

#### **Population below Poverty**

The percentage of population living below the poverty level in Clark County is approximately 10.9 percent. This compares to 13.8 percent of the U.S. population and 12.1 percent of the Washington state population living below the poverty level. The City of Vancouver has 14.8% of its population living in poverty which is higher than both the U.S. and Washington state percentages.

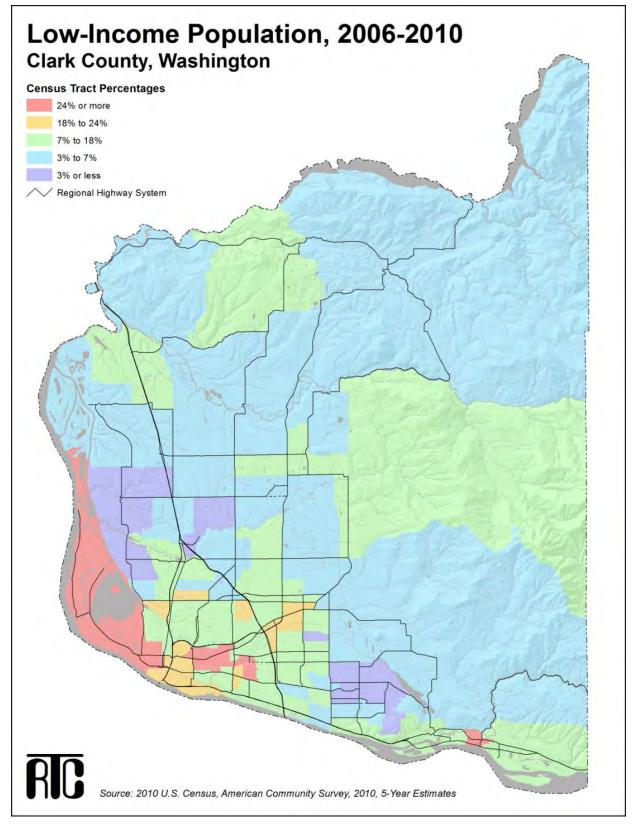
Table 7 shows the 2010 population living below the poverty level for Clark County and its incorporated cities. The data is sourced from the 2010 American Community Survey, 5 year average 2006-2010.

Figure 5 maps the distribution of the region's low-income populations, and identifies poverty impacted geographic areas and communities within Clark County. Census tracts with poverty rates equal to or higher than the regional threshold – 12.6 percent of persons below the federal poverty level - are shaded in yellow/pink, whereas census tracts with poverty rates lower than the regional threshold are shaded in blue/purple. Concentrations of poverty can be seen within Vancouver's urban core, in the Fruit Valley neighborhood, along the Fourth Plain corridor and around the I-5/78th Street interchange area in Hazel Dell.

Location	Population below Poverty Level	Percentage of Total Population
Clark County	44,669	10.9%
Vancouver	23,426	14.8%
Camas	1,177	6.4%
Battle Ground	1,754	10.8%
Washougal	1,789	13.6%
Ridgefield	382	8.8%
La Center	121	4.6%
Yacolt	104	7.0%

#### Table 7: Population Living in Poverty

US Census, American Community Survey, 5 Year (2006-2010)



## **Households with No Vehicle**

The proportion of households with no vehicle in Clark County is approximately 1.1 percent. This compares to 9.1 percent of U.S. households and 6.7 percent of Washington State households living with no vehicle. Table 8 shows the number of households with no vehicle for both Clark County and incorporated cities. The data is sourced from the 5-year average American Community Survey data (2008-2012).

Total Households	with No Vehicle	Percentage of Total Households
158,365	1,685	1.1%
65,954	588	0.9%
5,235	69	1.3%
5,544	73	1.3%
5,142	92	1.8%
1,564	10	0.6%
970	6	0.6%
507	0	0.0%
	Households 158,365 65,954 5,235 5,544 5,142 1,564 970 507	HouseholdsVehicle158,3651,68565,9545885,235695,544735,142921,564109706

#### Table 8: Households with no Vehicle

US Census, American Community Survey, 5 Year (2008-2012)

### **Persons with Disability**

The Human Services Transportation Plan focuses on people with special transportation needs. Table 9 shows the percentage of 2012 population in Clark County living with some type of disability; hearing, vision, cognitive, ambulatory and those unable to care for themselves. The data in Table 9 is provided by age group and it is notable how the percentage of those living with disabilities rises significantly in the 65 year plus age group.

Clark County					
Ages	Hearing	Vision	Cognitive	Ambulatory	Self-Care
5 to 17	0.6%	0.5%	4.3%	0.6%	0.9%
18 to 64	2.3%	1.3%	5.3%	4.6%	1.8%
65 and Over	16.6%	5.6%	10.3%	23.1%	9.0%
				100 400 2012	F V (2000 2012)

US Census, ACS 2012, 5 Year (2008-2012)

#### Veterans

Veterans in our community may also have special transportation needs to access services. Table 10 shows the estimated number of Veterans living in Clark County and its incorporated cities in 2009. Data is sourced from the American Community Survey, 5 year average data, 2005-2009.

	2009 Veterans	
Location	Population	
Clark County	37,813	
Vancouver	1,808	
Camas	1,370	
Battle Ground	1,060	
Washougal	1,328	
Ridgefield	410	
La Center	237	
Yacolt	106	

Table 10: Population wi	th Veterans Status	(from ACS 5 Year
-------------------------	--------------------	------------------

American Community Survey, 5 Year, 2005-2009

While the previous section focused on the numbers of those who may have special transportation needs, this section focuses on where people with special transportation needs come from and where they may wish to go to access services and jobs.

## **Common Trip Origins**

Special needs population groups are located throughout the Clark County region, with the highest concentrations occurring within incorporated cities. Origins where individuals begin their trip include cities, communities and rural areas.

### **Major Trip Destinations**

Places to which people with special transportation needs may wish to travel in the Clark County region include medical centers, shopping districts, social service providers, recreational opportunities, schools, and childcare facilities. Clark County is part of the bi-state Portland-Vancouver metropolitan area so some common trip destinations are south of the Columbia River in Oregon. Some of the popular trip destinations are summarized below:

#### **Medical Centers**

- PeaceHealth Southwest Medical Center, Vancouver WA
- PeaceHealth Southwest's Memorial Campus Urgent Care, at 3400 Main Street, Vancouver WA
- PeaceHealth Medical Group with offices in Battle Ground, Fisher's Landing, Main Street, and 87<sup>th</sup> Avenue.
- Legacy Salmon Creek Hospital, Vancouver WA
- Kaiser Permanente Clinics. Clinics are located throughout Clark County and clinics and hospitals are located in Portland OR
- The Vancouver Clinic at 87th Av. & Mill Plain and branches throughout Clark County, WA
- Clark County Center for Community Health at 1601 E Fourth Plain, Vancouver WA. The Center houses a number of service divisions such as Clark County Public Health, Clark County Department of Community Services, Clark County Veteran's Assistance Program, Cowlitz Indian Tribe Health & Human Services, SeaMar CHC and facilities for mental health and substance abuse.
- Sea Mar Community Health Centers, including at 7410 E Delaware Lane, Vancouver and clinics in Battle Ground and Washougal. A new east Vancouver facility is to be located south of SE 34<sup>th</sup> Street just west of SE 192nd Avenue.
- Free Clinic of Southwest Washington, 4100 Plomondon, Vancouver WA
- Dialysis centers, throughout the region
- New Heights Clinic, 8000 NE 58th Ave, Vancouver WA
- Cowlitz Tribal Health Center, new facility at 7700 NE 26<sup>th</sup> Avenue, Vancouver just south of NE 78<sup>th</sup> Street.
- Veterans Administration (VA) and Oregon Health Sciences University Hospital – Portland, OR
- Cancer treatment centers throughout the region
- Mental health and drug/alcohol treatment centers in the region

#### Education

- Public Schools Located throughout the region
- Clark College main campus and CTC campus, Vancouver, WA
- WSU-Vancouver Salmon Creek area of Clark County, WA
- Washington State School for the Blind at 2214 E 13th, Vancouver WA
- Washington State School for the Deaf, at 611 Grand, Vancouver WA
- The Skills Center at 12200 NE 28th Street, Vancouver WA

#### **Childcare and Children's Facilities**

- Head Start at NE Coxley Driver, Vancouver WA
- EOCF located at centers throughout region
- Childcare facilities located throughout the region with concentrations in dense urban areas

#### **Employment: Entry Level and Major Employers**

- Partners in Careers at 3210 NE 52nd Street, Vancouver WA
- Goodwill Industries located at several locations in Clark County, WA
- Innovative Services, 9414 NE Fourth Plain Rd, Vancouver, WA
- Worksource at Towne Plaza, 5411 E Mill Plain, Vancouver WA
- Westfield Vancouver Mall, 8700 NE Vancouver Mall Drive, Vancouver
- Manufacturing sites such as Columbia Business Park, Port of Vancouver and west Vancouver industrial areas, Ridgefield Junction
- SEH America located on 112th Ave at 39th Street, Vancouver WA
- Wafer Tech, 5509 W Parker Street, Camas, WA
- Charter Communications, 521 NE 136<sup>th</sup> Avenue, Vancouver WA

- Church & Dwight Inc., 10 S 56th Place, Ridgefield WA
- Corwin Beverage, 219 S Timm Road, Ridgefield WA
- Dollar Tree Distribution Center, 8400 S Union Ridge Parkway, Ridgefield WA

#### **Shopping Districts**

- Westfield Vancouver Mall, Vancouver WA
- Vancouver Plaza
- Hazel Dell Town Center
- J&M Plaza
- Wal-Mart 4 locations in Vancouver, 1 in Battle Ground
- Goodwill stores at various locations throughout Clark County
- Value Village at 4th Plain & Andresen
- Commercial areas along highway corridors such as Mill Plain, Fourth Plain, Highway 99, 164th Avenue, and 192nd Avenue as well as Camas, Washougal, Battle Ground city centers

#### **Social Services/Housing**

- Department of Social and Health Services at various locations including 5411 E Mill Plain Blvd and 907 Harney Street in downtown Vancouver, WA
- Human Services Council, at 120 NE 136th Avenue, Vancouver WA
- Vancouver Housing Authority Administration, at 2500 Main Street, Vancouver WA
- Vancouver Housing Authority (VHA) housing located throughout region
- Inter-Faith Treasure House of Camas/Washougal at 91 C St, Washougal
- The ARC of Clark County at 6511 NE 18th St, Vancouver, WA

- Columbia River Mental Health Services (CRMHS) at 6926 E 4th Plain Blvd, Vancouver and 7415 NE 94th Ave, Vancouver
- Area Agency on Aging and Disabilities of Southwest Washington (AAADSW) at 201 NE 73rd Street, Vancouver
- Share, Fromhold Service Center, helping the hungry and homeless at 2306 NE Andresen Road, Vancouver WA
- Food Banks located throughout the region
- Churches Located throughout the region
- Open House Ministries at 900 W 12th St, Vancouver, WA

#### Recreation

- Firstenburg Center, 700 N.E. 136th Ave., Vancouver WA
- Luepke Center/Marshall Center, 1009 E McLoughlin Blvd., Vancouver WA
- Fitness Centers located throughout region
- Bowling alleys located throughout region
- 40 et 8 Bingo, 7607 NE 26th Ave., Vancouver WA
- Parsley Center, 2901 Falk Rd., Vancouver WA
- Propstra Aquatic Center, 605 North Devine Rd., Vancouver WA
- YMCA, 11324 NE 51st Circle, Vancouver WA
- YWCA, 3609 Main St., Vancouver WA
- Esther Short Park in downtown Vancouver
- Athletic clubs located throughout region with concentrations in urban areas)
- Libraries located throughout the region

# **Existing Transportation Services**

In summary, Clark County's existing transportation services include C TRAN's fixed route service and C VAN paratransit service, connection with TriMet for fixed route transit to Portland, Oregon, connection from Skamania County through services provided by Skamania County Senior Services which is contingent on continued funding, and connection from Cowlitz County with service provided by CAP through the Lower Columbia Community Action Council which is also contingent on continued grant funding. In addition, there are medical transportation, school district transportation, taxi service, and rides provided by a limited pool of volunteers. The Human Services Council's Transportation Brokerage arranges rides for seniors, low income individuals and people with medical needs and disabilities through contracts and arrangements with a variety of transportation providers. The Brokerage service is also dependent on continued grant funding.

### **Description of Providers**

#### **C-TRAN Fixed Route Service**

Clark County Public Transportation Benefit Authority (C-TRAN) provides public transit service in Clark County but C-TRAN's service area does not include rural areas of Clark County. C-TRAN's service area includes the city of Vancouver and its urban growth boundary, and the city limits only of Battle Ground, Camas, La Center, Ridgefield, Washougal, and the Town of Yacolt (see Figure 6). C-TRAN operates a fixed route bus system with urban and suburban routes, express commuter service to destinations in Portland, limited routes that connect with light rail in Portland, and a vanpool program. C-TRAN also provides general purpose dial-a-ride/ deviated fixed route, Connector service, and Americans with Disabilities Act (ADA)compliant paratransit service. C-TRAN's bus fleet is entirely ADA-compliant and equipped with wheelchair lifts. All fixed route service buses are liftequipped to make boarding easier for customers.

Figure 7 maps C-TRAN's fixed route bus system with details available on <u>C-TRAN's website</u>. C-TRAN operates local urban buses, express commuter limited stop buses, and innovate Connector routes. Service operations on some routes begin as early as 4:50 a.m. and end as late as 12:45 a.m. on weekdays, 6:20 a.m. to 12:30 a.m. on Saturdays, and 6:20 a.m. to 12:30 a.m. on Sundays/holidays. C TRAN's fixed route service delivered 6.6 million rides in 2012 and C VAN paratransit service provided 217,468 rides in 2012. C-TRAN offers discounted fixed route fares for low income individuals,

seniors, youth, and people with disabilities. These fares have eligibility guidelines.

C-TRAN's system includes three transit centers and eight park and ride lots. C-TRAN park and ride facilities provide more than 2,000 parking spaces at the eight locations. C-TRAN maintains approximately 1,080 bus stops, 220 passenger shelters, benches and Simme seats throughout the fixed route system. C-TRAN installed solar-powered shelter flashers at transit stops which provide passenger-activated illumination for safety and to more easily read posted schedule information, at bus stops along key transit corridors. Simme seats provide durable seating at bus stops that do not have enough ridership to merit a shelter. All C-TRAN buses are also equipped with a bicycle rack that holds two bicycles. C-TRAN provides instruction and assistance to bicyclists who plan to use transit for part of their trip. Bike lockers are provided at most of C TRAN's transit centers and park and ride lots.

Figure 6: C-TRAN Service Area

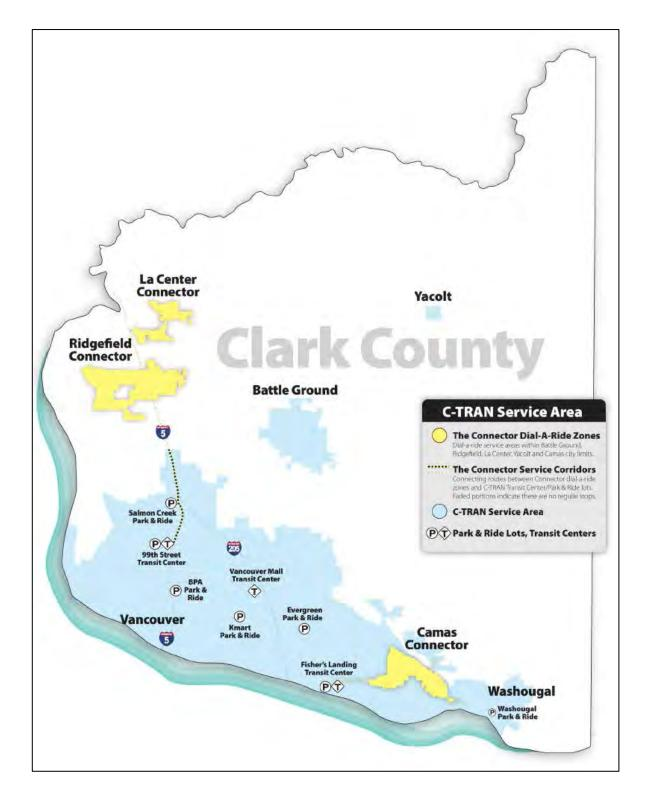
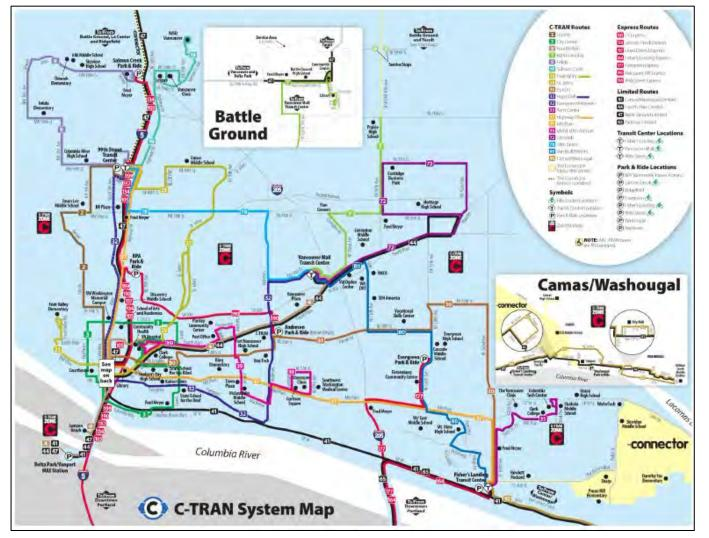


Figure 7: C-TRAN System Map



#### **C-VAN Paratransit Service**

C-TRAN also provides an ADA-compliant paratransit service, known as <u>C-VAN</u>. Paratransit service is provided inside the Vancouver urban growth boundary (UGB) and within three-quarters of a mile of all C-TRAN fixed routes operating outside Vancouver's UGB, Figure 8 provides a map of the C-VAN service area. C-TRAN attained full compliance with the ADA in January 1997. Connections with TriMet's LIFT service, operating in the Portland, Oregon metropolitan region, are made at the Parkrose and Jantzen Beach transit centers. C-TRAN continues to utilize a functional assessment process to determine eligibility for paratransit services

Table 11 provides a summary of C-VAN paratransit service hours and ridership for selected years between 1998 and 2012.

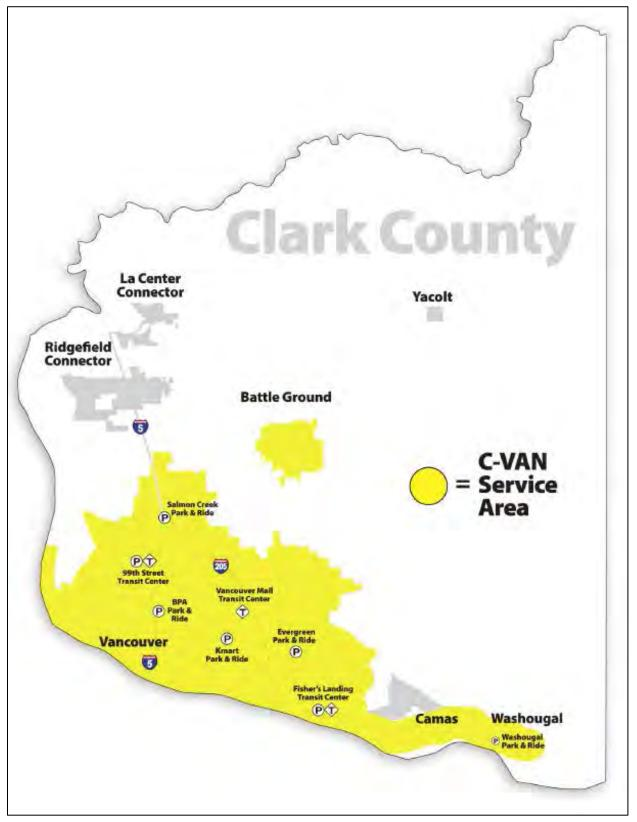
Year	Paratransit Trips	Revenue Hours Per Year
1998	186,665	67,769
2000	162,130	55,308
2005	179,774	67,629
2010	218,104	80,555
2012	217,468	86,529

#### Table 11: C-VAN Service and Hours

C-TRAN TDP

With forecasts of significant growth in paratransit service in the coming years, managing the costs of this service is a challenge for C-TRAN. In 2012, the cost per passenger boarding of C-VAN averaged \$39 while fixed-route passenger boarding costs averaged \$4.70. In 2009, C-TRAN convened a group of paratransit community stakeholders to discuss the service and identify a range of strategies to help C-TRAN manage it. ADA Task Force developed a series of recommendations that were adopted by C-TRAN's Board of Directors and are being implemented by staff. The ADA Task Force convened in 2013 and worked to update policies and make recommendations for C-VAN. Policies on no shows, door to door service, service boundaries, conditional eligibility, coordination with fixed route service, the travel training program and coordination with other social service agencies and transportation programs were all reviewed, public open houses held and recommendations submitted to the C-TRAN Board for adoption in January 2014.

Figure 8: C-VAN Service Area



#### **C-TRAN's Travel Training Program**

C-TRAN offers a Travel Training program that provides customized training to seniors and individuals with disabilities so they become comfortable riding the bus. Participants learn the skills necessary to plan trips and travel across the C TRAN system. Travel trainers also teach the use of securement straps for individuals using mobility devices who ride fixed route buses. The straps helps ensure mobility devices can be quickly and safely secured. In past years, the Travel Training program has been funded with Federal Transit Administration New Freedom formula funding which was discontinued with the new federal transportation act, MAP-21, Moving Ahead for Progress in the 21st Century.

#### **C-TRAN's Travel Ambassador Program**

C-TRAN trains volunteers to offer their services as Travel Ambassadors to help others learn how to use fixed route buses. Seniors are being sought to help other seniors learn how to use C-TRAN.

#### **Innovative Transit Service: Connector Service**

C-TRAN operates three general purpose, equally-accessible, dial-aride/deviated fixed route services, called <u>Connectors</u>. These routes serve central Camas and the cities of Ridgefield and La Center. Connctor service takes standing ride reservations, same day reservations as available, and also boards customers at identified stop locations.

#### **C-TRAN Shopping Shuttle**

The <u>shopping shuttle</u> was one of the ADA Taskforce's original recommendations. C-TRAN's Shopping Shuttle provides residents of Smith Tower, Lewis & Clark, and Columbia House apartments direct access to major shopping destinations, twice monthly. C-TRAN provides fliers with details of the service including dates, times, and locations for pick-up and drop-off.

#### **C-TRAN's Vanpool Program**

The <u>vanpool</u> program was instituted by C-TRAN and has become a highly successful program for helping commuters share a ride to work locations.

#### Plans for Future Transportation Services: C-TRAN's 20-Year Transit Development Plan, C-TRAN 2030

C-TRAN adopted a 20-Year Transit Development Plan, <u>C-TRAN 2030</u>, in June 2010. C-TRAN 2030 provides the framework on which to build public transportation to support the future transportation needs of Clark County. It sets in place a plan to preserve existing service levels with improvements that include two new bus routes in east Vancouver, increased frequencies on many existing bus routes, meeting the growing demand for paratransit service for people with disabilities (C-VAN), two new park and rides with increased commuter service to downtown Vancouver and Portland, C-TRAN's first bus rapid transit line with service along Fourth Plain Boulevard, and operations and maintenance costs of light rail in downtown Vancouver as part of the Columbia River Crossing Project. The C-TRAN Plan includes a funding strategy that outlines potential revenues and assumptions to fund the transit system into the future.

C-TRAN's 20-year Transit Development Plan will be updated in the near future.

#### Human Services Council: Transportation Brokerage

The Human Services Council Transportation Brokerage arranges rides for elderly, low income and people with medical needs and disabilities through contracts and arrangements with a variety of transportation providers. This service is highly valued in the community by people that have no access to C-TRAN or C-VAN services or for people for whom regular transit service does not work. Continuation of the Brokerage services is dependent on grant funding.

#### **School Student Transportation**

Pupil transportations refers to the transportation system used to transport students to and from school and school related activities. Generally each school district has buses and vans used to transport students. Clark County has eight school districts as well as the Educational Service District, ESD 112, which pools resources to ensure equitable educational opportunities for all students.

#### **Inter-City Bus Service**

Inter-city bus service to cities throughout the northwest and nation-wide, provided by Greyhound Bus Lines, is no longer available from Vancouver. The Greyhound bus service stop in Vancouver, WA closed on January 1, 2009. Vancouver residents now have to travel to Portland, Oregon to access this service. Bolt bus service now serves the I-5 corridor. Vancouver residents must access the Bolt Bus service in downtown Portland, Oregon.

Connection with Skamania County is provided through Skamania Senior Services and connection with Cowlitz County provided by CAP managed by Lower Columbia Community Council. Connections to both Skamania and Cowlitz counties are subject to continued grant funding.

#### **Public/Private Providers**

There are also a number of public or private providers that provide limited, miscellaneous transportation services in the region. This includes Catholic Community Services that operates a volunteer driver program, Cowlitz Tribal Transportation service, Veterans Transportation (DAV), private taxi companies, Blue Star Van services, vans operated by private facilities such as retirement living centers, and others.

#### **Other Transportation Services**

In addition to services listed above, there are a number of other transportation services that are available to county residents or employers, such as RideshareOnline, and others. In addition, there are a number of park-and pool facilities located in the region where people can meet to carpool.

### **Planned Future Transportation Services in the Region**

In addition to C-TRAN's future plans for public transportation system development, Southwest Washington Regional Transportation Council (RTC) also plan for a multi-modal transportation future in the Metropolitan Transportation Plan for Clark County (December2011). Local Comprehensive Growth Management Plans also address future transit needs to support local growth and economic development.

Providing better public transit services can help to support the development goals of the region and add to the region's quality of life. However, increased service will require increased funding. When growth in population and travel demand exceeds supply, creative transportation options must be considered.

# **Needs Gaps and Analysis**

This section of the Human Services Transportation Plan examines the unmet needs for transportation services in the Clark County region. The analysis addresses not only the demand for service among the transit disadvantaged population, but also among members of the general public. The identified needs for improved transportation services was based on demographic analyses and input from service providers, stakeholders and the general public. The data and transportation survey analyses as well as consultation with stakeholders at numerous Accessible Transportation Coalition Initiative meetings resulted in the identification of transportation service gaps in the Clark County region.

#### **Existing Service Coverage**

The main public transportation service options in Clark County are provided by C-TRAN fixed-route service and C VAN paratransit service. However, transit service is not county wide. Other services include pupil transportation, public/private providers, Amtrak service at the Vancouver station, BoltBus service available at stops in Portland and brokered special needs transportation trips through the Human Services Council. Transportation needs were discussed at regular ATCI stakeholder meetings held in Clark County from 2011 to the present as well as at community meetings and one-on-one phone calls.

#### **Identified Issues**

Through stakeholder meetings, survey analyses and public outreach the following issues were identified:

- Meeting the growing demand for special transportation services.
- Providing mobility management services to coordinate comprehensive transportation information to the community and facilitating access to the most effective transportation services for those seeking transportation. The need for a "1-Call, 1-Click" program was discussed to make access to transportation services easier and more efficient for those who need to make trips.
- Raising awareness of special transportation service options for those that need them. This could be one of the functions of a mobility manager.

- Accommodating a wide range of individuals' transportation needs with the acknowledgement that current services do not meet the diverse range of special service transportation needs.
- Meeting the special transportation needs for residents of the rural areas where public transportation is not available. The rural areas of Clark County are not part of C-TRAN's service area for fixed route or C-VAN paratransit service.
- Meeting the special transportation needs resulting from the limited hours of transit service. We heard from the community that this creates problems for workers getting to and from their jobs and our Special Olympics athletes who may be able to use transit to get to their training but find service finished for the day when they get out of the practice.
- Maintaining curb to curb transportation for those not able to use fixed route service.
- Continuing travel training and travel ambassadors programs to support special needs clients who would prefer to learn how to use fixed route transit services rather than be dependent on paratransit service.
- Ensuring transportation to medical appointments. Life-sustaining medical treatments are a priority but there is growing demand for medical trips of all types including preventative appointments.
- Improving transportation access and circulation in the vicinity of Clark College, the Vancouver VA Complex and Clark County Public Health services center is important for health care and educational needs.
- Expanding the Human Services Council's Reserve-a-Ride program to help meet demands for special needs transportation. This program can only meet the most urgent needs for life-sustaining medical appointments. The program has had to be designed to fit the limited funding. This Program is primarily focused on people who cannot use the fixed route transit or C-VAN system and have no other means for getting to appointments. Many live in the rural areas of the county not served by transit. When requests come in to HSC it takes a lot of creative cooperation between transportation entities to find a workable solution. Ideally, this program needs further funding support.

- Investigate and encourage services being taken to the special needs populations instead of them having to travel to services. Examples are health screening and dental services can be provided in mobile units that can travel to the client.
- Providing transportation services to support our seniors being able to "age in place", to enable them to access vital services such as medical, shopping, and to make recreational trips to avoid social isolation.
- Providing transportation of seniors to nutrition programs.
- Providing transport to adult day care services. Innovative Services runs an adult day health care center. Many clients are in wheelchairs and use C-VAN. However, many reside in rural areas (e.g. Amboy, Hockinson) are not covered by C-VAN. C-VAN will meet clients at the edge of the service area but it is often difficult for the caregiver to get clients to these locations. Many of the adult day care users used to receive transportation funding through the Medicaid program but with shrinking funding this service was cut.
- Ensuring the Cowlitz Tribe Transit Service can help to get clients to medical appointments in Clark County and to the new Cowlitz Tribal Health facility which will open on NE 78<sup>th</sup> Street just east of I-5. The Cowlitz Tribe Transit Service is a public transit agency covering rural areas of Lewis and Cowlitz counties. The biggest challenge is getting people into the Portland- Vancouver area to medical appointments not available in Cowlitz and Lewis counties. Current funding allows transportation to connect with other services such as CAP and then C-TRAN service. However, for people who are unwell it is exhausting for them to have to make connecting transfers. C-TRAN's service area reduction impacted the Tribe's transportation. The Cowlitz Tribe would like to have capability of getting people all the way to the door of their medical appointments in Vancouver. Cowlitz Tribe Transit service also faces funding challenges with capping of FTA funding. Despite having opened a new clinic facility in Longview there is still need to get to more specialized medical services in Clark County.
- Providing transportation to employment opportunities. Some employees need expanded transit service hours to accommodate their work schedule. Getting people from the rural area to employment opportunities is challenging. Many people have been able to take advantage of the Human Services Council's

Employment Transportation program to get to work-related activities including employment, job search and training. With MAP-21 funding program changes, the future of the Job Access and Reverse Commute-type program remains uncertain. It takes time for people with developmental disabilities to develop skills and routines to enable them to use transit to allow them to maintain a job. The HSC's Employment Transportation program has to limit eligibility for assistance.

- Meeting the challenges of getting children to/from childcare on their parents' way to and from work if parents are dependent on public transportation.
- Use of flex vehicle programs such as Car2Go and ZipCar can be beneficial to lower income clients unable to affords their own vehicle.
- Providing transportation for the youth in our community who are unable to drive themselves. There is large demand but little service. Youth need transportation to employment search activities, to jobs and to volunteer activities. The Human Services Council would like to be able to provide service to youth, especially from low income households, to address transportation needs for social connectivity, involvement in the community and children with disabilities getting to where they need to go. However, the HSC can currently only meet the highest priority transportation needs, i.e. life sustaining medical trips.
- Dealing with changing transportation eligibility criteria for those trying to access medical appointments, e.g. travel to and from mental health appointments and preventative medical appointments is not covered under Medicaid. There is concern that people who are just above the eligibility level for Medicaid are without transportation and cannot afford transportation. The poverty level is increasing and people who typically would not have been in the situation of being without their own transportation are now finding themselves in a difficult situation.
- Coordinating with the Veterans Administration to help our Veterans gain access to transportation, particularly for access to medical appointments.
- Meeting the special transportation needs of the homeless. There are requirements to get homeless students to a school base to

provide a stable environment for them. This is an unfunded mandate required by the McKinney-Vento Homeless Assistance Act; the primary piece of federal legislation dealing with the education of children and youth experiencing homelessness in U.S. public schools. It was reauthorized as Title X, Part C, of the No Child Left Behind Act in January 2002. ESD 112 and school districts struggle to meet homeless student transportation needs. ESD 112 has a fleet of 50 buses and serves 23 school districts in the Southwest Washington region. ESD 112 provides the high cost, low incidence transportation needs of the school districts and typically serves about 200 homeless students per year. In any given month, ESD is typically meeting the transportation needs of about 100 homeless students many of them living in shelters. The challenge of providing transportation for the homeless students is that they are highly transitional and often move before a ride is established. There is evidence in our community of students living in cars with their parents who have no gas money to move the car. The families have been evicted, have no place to go and will not leave their car for fear it will be towed away and they will lose everything they have. These students are not making it to school. Homeless clients do not want to take housing out in the rural area because they have no way of getting into the urban areas to access jobs and services in a reasonable amount of time.

Increasing the number of volunteer drivers in the community. There are growing needs for volunteers to help special needs clients get to appointments, grocery shops as well as other essential services. There is also need for drivers who can drive the personal vehicles of those with disabilities unable to drive themselves. Volunteer drivers usually volunteer their time and use their own vehicle and insurance. There may be compensation for gas used. The state has guidelines and a rate of compensation recommended for volunteer drivers. Catholic Community Services currently provides volunteer drives but has identified a number of challenges their clients face: 1) Transportation for Veterans who cannot drive to the Vancouver VA facility to get to appointments or enable them to take the shuttle service to the Portland VA Hospital, 2) transporting people to preventative medical appointments (e.g. colonoscopies) where patients need a driver, 3) the recessionary economy caused transportation impacts with people being hesitant to ask for help from relatives and friends who fear they will lose their jobs if they take time out to help others, 4) some medical transportation is not covered by Medicaid, e.g. mental health

appointments; Catholic Community Services will take clients if they qualify for a program, and 5) the struggle to attract and increase the number of volunteer drivers to meet increasing demand.

- Veterans Transportation. There are growing numbers of Veterans in our community with growing travel demands. The Human Services Council and VA has worked on several pilot programs to help coordinated transportation delivery.
- Establishing a community vanpool to help fill gaps in transportation services.
- Working with emergency service providers to ensure planning for emergency management situations such as evacuation of area residents in the event of an earthquake, fire etc. Those with special transportation needs are particularly vulnerable at times of emergency. Although Memoranda of Agreement are in place between CRESA, C-TRAN and ESD-112, there is need for continual coordination to ensure everyone knows the expectations, emergency plan implementation should be reviewed periodically and everyone should know how to respond to implement that Plan. There is need for constant plan refinement and practice to make sure we are adequately prepared.
- Using emerging technology to help special needs populations use transportation services. This includes use of technology to dispatch transportation services most efficiently as well as wayfinding technology for clients who may have hearing and/or sight disabilities.
- Meeting the challenges of funding for special needs transportation and the costs to clients, especially those with low incomes, seniors and those with disabilities. There are shorter-term funding challenges as well as long-term challenges of a growing, aging baby boom generation. In addition, aging often brings with it the challenges of living with disabilities. Numerous programs have faced cuts and there is only limited revenues available to fulfill needs. Grant requests are often not fully funded. Public transportation in Washington State is largely funded from sales tax revenues which have become more volatile as a result of the Great Recession. In comparison, Oregon funds transit from business and occupation taxes. Washington State may need to address diversifying revenue sources for transit to meet growing service demand.

#### How to Help Fulfill Special Transportation Needs in Clark County:

- A mobility manager to help special needs populations gain access to transit and other transportation opportunities.
- Additional education, outreach, and training about public transportation and mobility opportunities.
- Additional public transportation services including earlier and later fixed route and door-to-door service, to enable access to educational, employment, medical and other basic services.
- Expand transportation service for youth.
- More volunteer drivers to provide services.
- Additional transit facilities such as shelters, benches and lighting to provide a comfortable and safe transit experience.
- Additional use of technology with intelligent transportation solutions to enable improved efficiencies in transit service provision.

# Technology

The application of advanced technologies can assist transit providers by making their operations more efficient, safe, and attractive. Technology can aid in the planning and coordination of transportation services and can enhance the travel experience of users. Intelligent Transportation Systems (ITS) includes a broad group of technology based solutions that can be applied to transportation issues and they include: Automatic Vehicle Location (AVL), Computer Aided Dispatch (CAD), Traveler Information Systems (TIS), and electronic payment and collection systems. C-TRAN uses AVL, CAD and TIS systems. Stakeholders discussed the use of enhanced ride-scheduling software to more efficiently schedule trips and volunteer drivers. However, client confidentiality requirements may limit the possibilities.

The following ITS solutions have been and should continue to be considered for implementation to improve transportation services:

Computer Aided Dispatch (CAD). Automated or computer-assisted reservations, scheduling, dispatching, and billing systems can streamline the trip reservations process, improve the efficiency of vehicle schedules, enhance the capability of dispatchers, and upgrade the tracking and reporting of customer and trip data. C-VAN uses a sophisticated dispatch system.

- Internet-based Scheduling. Internet based scheduling capability where a customer can schedule, confirm, and cancel their own trips without ever talking to the transportation provider.
- Automatic Vehicle Location (AVL). AVL technology uses Global Positioning System (GPS) capabilities to identify the location of vehicles in real time.
- Mobile Data Terminals (MDT). MDT provides a means for dispatchers and drivers to exchange information about schedules, trips, passengers, or vehicles electronically, which can improve the accuracy of information, as well as reduce the need for voice communications.
- Call Center. A region-wide, "1-Call, 1-Click" telephone call center would enable access to databases that include information about both formal and informal transportation options in the region. A customer can call and receive assistance from a live customer service representative.
- Smart Cards. Smart cards can be programmed to collect, store, and provide information about an individual customer. Smart Cards can be used to cover a variety of programs.
- Wayfinding. Improvements in technology can help passengers with wayfinding without having to ask for driver assistance.

# **Coordinated Approach to a Regional Challenge**

It will take a coordinated and sustained regional approach among transportation providers, human and social service agencies and the community to address the issues identified in meeting the transportation service demands of those with special needs. The HSTP outlines a range of strategies that can address the public transportation needs of those with disabilities, low-income, and elderly populations.

A coordinated approach offers advantages whereby transit, human, and social service agencies can all benefit from cooperative strategies that assist disabled, low-income, and elderly to pursue activities and services. Stakeholders will benefit from information sharing and shared development of solutions to the transportation needs of the entire population in addition to those with special needs.

# **Strategies to Address Regional Needs**

This section identifies a number of strategies focused on helping disabled, low-income, and elderly travel to needed services and activities. Based on the strategies identified in this plan, local agencies will cooperatively develop projects to meet identified transportation needs.

#### **Maintain Existing Transportation Services**

Maintaining existing transportation services is paramount for the special needs populations. Their choices are already limited so maintaining the services they have, including the Human Services Council's Employment Transportation Program and Reserve-A-Ride Transportation Program is so important.

#### **Mobility Management**

A mobility manager would help identify community transportation options and work with community partners to coordinate individual transportation solutions for those with disabilities, low-income, and elderly populations as well as increase awareness of transportation services.

#### **Travel Training**

Clients are delighted to be able to receive travel training to make them comfortable in their knowledge about and understanding of how to use the fixed route transit system. The travel training program should be expanded if use of the program warrants because this is a way to increase fixed route transit system usage and decrease relatively expensive paratransit service.

#### **Volunteer Drivers**

Many trips could be efficiently and cost-effectively served by volunteer drivers. There is a continual need to recruit and train additional drivers to provide needed trips to services.

#### Apply Advanced Technology

The application of advanced technologies can help transit providers by making their operations more efficient, safe, and attractive to riders. Types of systems include computer aided dispatch, automatic vehicle location, route planning using Geographic Information System capabilities and traveler information systems.

### Clark County Public Health/VA Vancouver Campus/Clark College Campus Access and Circulation

Clients have asked that transportation access to these adjacent campuses be improved and circulation between them established.

#### **Replace and Expand Transit Fleet**

Replace and expand the transit fleet to maintain existing service and improve service.

#### **Additional Transit Service and Hours**

Provide transit expanded service hours to meet the needs of those who are dependent on transit. This would enable better access to services, recreational activities and additional jobs.

#### **Transit Facilities and Amenities**

Additional park-and-rides, transit shelters, and other amenities may attract additional riders to the existing system. People using mobility devices need shelter as they wait for fixed-route transit buses.

#### **Outreach and Education**

Expanded and coordinated outreach and education is needed to inform the public of the mobility options in the region. This may include everything from a program to educate potential transit riders how to use public transit, to improved advertising and Web page. Responders to the Human Services Council survey indicate that a significant portion of the population is unaware of the services that are available.

#### **Community Vanpool Program**

A community vanpool program can provide maximum flexibility in providing transportation to employment, education, and youth recreational opportunities.

#### **Building Codes**

Building codes and building designs should be reviewed to make it easier to provide bus service to the door of a facility. Building up to the street line

with no setback requirements allows pedestrians to get to the door of a building without having to navigate a sea of parking. Car parking spaces may be provided at the rear of a building.

# **Chapter 3: Skamania and Klickitat Counties**

Both Skamania and Klickitat Counties are located in the southern portion of the state of Washington along the north banks of the Columbia River. The back of this chapter includes maps of both Skamania and Klickitat Counties.

Stevenson is the Skamania County seat and lies approximately 45 miles east of Portland, Oregon and Vancouver, Washington. Skamania County has approximately 1,600 square miles within its boundaries and is home to about 11,000 residents, Gifford Pinchot National Forest, Mount St. Helens, and the Columbia River Gorge National Scenic Area. Most of the residents live in the southern-most part of the county near SR-14, a major east-west state highway that provides access between eastern and western Washington State. Several Columbia River bridges that provide access into the State of Oregon also serve the region. The population of Skamania County is spread throughout the communities of Stevenson, Carson, Stabler, Home Valley, Mill A, Willard, and Underwood.

Klickitat County is located in south central Washington and has a geographic area of 1,880 square miles and ranks 16th in size among Washington's 39 counties. Bordering Klickitat County are Skamania County to the west, Yakima County to the north, and Benton County to the east. The Columbia River forms the southern border. The southernmost portion of the Yakama Indian Reservation extends into northern Klickitat County. The Klickitat and White Salmon rivers, both tributaries of the Columbia, flow through Klickitat County. The county's economy is based on farming, timber, tourism, landfill, and wind power. Goldendale is the county seat.

Both Skamania County and Klickitat County are rural and often lack the employment, medical, higher education, and other services that residents may need. Finding these services may require significant travel. For those people who cannot or do not drive or have a car, getting where they need or want to go can be a problem. A large portion of both Skamania and Klickitat County's work force commutes outside of their county for work. Residents must travel out of the county to attend community college or state universities. Residents must travel outside the county for medical services that are not offered within the county. For those with disabilities, low income, or elderly, many of these essential trips can only be met through public transportation services. For these people, public transit is more than merely a ride - it is a lifeline. Despite the importance of public transit, the region's existing public transportation services cannot meet all the transportation demands of these targeted groups.

# **Stakeholders & Public Involvement**

Stakeholder and public involvement is the key to successful Human Services Transportation Planning. Engaging the appropriate organizations and individuals in planning efforts is critical to identifying the needs of the target population, the needs of the community and region, the transportation services available, and the identification of new solutions. Appendix A includes supplemental information on stakeholder and public outreach. The Stakeholder and Public Involvement process included the following steps:

- Identification and contact of stakeholders
- Hold stakeholder and public forums
- Perform a Public survey
- Skamania and Klickitat Community Network meetings
- County Transportation Policy Committee meetings
- Provide information on the HSTP on RTC's website

### **Stakeholder Coordination Checklist**

At the outset of the Human Services Transportation Plan development, the following agencies and institutions were contacted by e-mail or telephone and were invited to participate in the development process. Also, notices were placed in local newspapers.

- American Legion
- ARC of Washington State
- Bethel United Church of Christ
- Big Brothers Big Sisters of Columbia River Gorge
- Centerville School District
- City of Bingen
- City of Goldendale
- City of North Bonneville
- City of Stevenson
- City of White Salmon

•

- Clark College
- Columbia Gorge Community College
- Concepts in Community Living
- Custom Interface
- Department of Social and Health Services
- Educational Service District #112
- Fort Vancouver Library
- Goldendale Adventist Church
- Goldendale School District
- Hamilton Park Apartments
- Hear Journey Center
- High Cascade Forest
- Human Services Council
- Insitu
- Klickitat County Commissioners
- Klickitat County Adult Probation
- Klickitat County Health Department
- Klickitat County Senior Services
- Klickitat School District
- Klickitat Valley Health
- Lyle School District
- Martin's Gorge Tours
- Mid-Columbia Economic Development District
- Mid-Columbia Housing Authority
- Mid-Columbia Center for Living
- Mill A School District
- Mt. Adams Transportation
- Mt. Adams Wind River Work Center
- Mt. Pleasant School District
- Mt. View Foster Home
- Northshore Medical Group
- Northwest Justice Project
- One Community Health
- People for People
- Rock Cove Assisted Living
- Roosevelt School District
- Salmon Falls Retreat Center
- SDS Lumber
- Sea Mar Community Health
- Skamania County Chamber
- Skamania County Commissioners

•

- Skamania County Economic Development Council
- Skamania County Health Department
- Skamania County Senior Services
- Skamania Klickitat Community Network
- Skamania Lodge
- Skamania School District #2
- Skyline Hospital
- Slingshot Sports
- Stevenson Eagles
- Stevenson Carson School District
- Stevenson Food Bank
- Southwest Washington Agency on Aging & Disability
- Tribal Representative- Yakama Nation
- Trout Lake School District
- Washington Council of the Blind
- Washington State Association of the Deaf
- Washington Gorge Action Program
- White Salmon Elks Lodge
- White Salmon Seventh-Day Adventist Church
- White Salmon Valley School District
- Wishram School District
- WorkSource Columbia Gorge
- Washington State Department of Transportation
- Washington State University-Vancouver

### **Stakeholders and Public Forums**

As part of the Human Services Transportation Plan development, over 70 agencies and organizations were contacted and invited to participate in a stakeholder meeting or provide comments. In addition, stakeholders and citizens were invited to participate in several forums through the local newspapers (The Skamania County Pioneer, White Salmon Enterprise, and Goldendale Sentinel) and on RTC's Website.

Three Open Houses were held in the region between August 6 and 15 and approximately 12 stakeholders and 35 citizens participated. At each meeting, there was opportunity for participants to discuss current services, additional needs, and ideas for improving current services.

### **Human Services Council Survey**

In 2014, the Human Services Council conducted a transportation needs assessment for both Skamania and Klickitat Counties. The survey provides addition information on transportation challenges experienced by residents in the region. Both printed and online versions of the survey were available. As of the end of July 2014, a total of 86 Skamania County residents and 192 Klickitat County residents had completed surveys. Survey responses provided insight into transportation needs and will help service providers in determining how to best meet those needs. A summary of the survey results are included in Appendix B.

### Skamania Klickitat Community Network

The Skamania-Klickitat Coordination Committee meets on the second Thursday of each month and provides an opportunity for public agencies, non-profit organizations, and individuals to meet and coordinate services to enhance service needs within Skamania and Klickitat Counties. The development of the Human Services Transportation Plan has been discussed at these meetings. Approximately 12-15 stakeholders regularly participate. RTC will continue to engage stakeholders through the Skamania-Klickitat Coordination Committee meetings.

# Skamania and Klickitat County Transportation Policy Committee

The development of the HSTP was also discussed at meetings of the Skamania and Klickitat County Transportation Policy Committees. Participants on the Transportation Policy Committees include WSDOT, Counties, Cities, and Ports. The Transportation Policy Committees recommended adoption of the draft Human Service Transportation Plan at their October 2014 meeting, with the RTC Board scheduled to take action at their November 2014 meeting.

# **Emergency Management**

Public transportation plays a key role in disaster preparedness, response, and recovery. In response, Skamania County and Klickitat County have each adopted a County Emergency Management Plan. As part of these plans, Skamania County Senior Services and Mt. Adams Transportation are responsible for providing personnel and equipment in support of disaster mitigation, preparedness, response, and recovery upon the request of their County Department of Emergency Management.

# **Data and Information**

A required element of the Human Service Transportation Plan is to identify the transportation needs of the target population groups: individuals with disabilities, older adults, and persons with low incomes. This is accomplished by making observations of the population groups that are evident from a demographic analysis.

A demographic analysis of five major factors associated with analysis of mobility needs within Skamania and Klickitat counties is included in this section. The factors include: Population Density, Elderly Population, Population below Poverty, Households with no Vehicle, and Persons with disability. Tables are used to illustrate these factors. Maps illustrating the geography of each county are included at the back of this chapter.

The source of the data used in the analysis is the 2010 US Census and American Community Survey. The American Community Survey includes both 2010 One year results for county wide data and 2010 five year results for city data.

For purpose of this chapter, maps showing data were not used. Due to large Census geography in rural Skamania and Klickitat Counties, the mapping of data did not provide additional insight into the target populations.

# **Population Density**

Both Skamania and Klickitat Counties are rural counties with population density of approximately 7 and 11 persons per square mile respectively. This compares to a national and Washington State population density of 87 and 101 persons per square mile. The highest population densities are located in the Cities of Bingen, Goldendale, North Bonneville, Stevenson, White Salmon, and in unincorporated communities within each county.

Table 12 and 13 demonstrates the 2010 population densities for counties and incorporated cities in both Skamania and Klickitat Counties:

Location	Population	Pop/Sq. mile		
Skamania County	11,066	7		
North Bonneville	956	397		
Stevenson	1,465	888		
		U.S Census, 2010, SF1		

Location	Population	Pop/Sq. mile
Klickitat County	20,318	11
Bingen	712	1,148
Goldendale	3,407	1,352
White Salmon	2,224	852
		U.S Census, 2010, SF1

# **Elderly Population**

Approximately 14.3 percent of Skamania County population and 18.1 percent of Klickitat County population is age 65 and over. This compares to 13.0 percent of the U.S. population and 12.3 percent of the Washington State population are age 65 and over. While elderly population is located throughout the region, the highest concentrations of elderly residents are located in the cities of Bingen, Goldendale, North Bonneville, Stevenson, and White Salmon. Of these cities, Goldendale has the highest percentage of a population at age 65 and over. Of special concern are those aged 85 and over, who are often frail and need help in reaching services they may need.

Table 14 and 15 demonstrates the 2010 population age 65 and over for counties and incorporated cities in both Skamania and Klickitat Counties:

Table 14: Skamania County Elderly Population

Location	Population	Percentage
Skamania County	1,581	14.3%
North Bonneville	141	14.7%
Stevenson	224	15.3%
		U.S Census, 2010

#### Table 15: Klickitat County Elderly Population

Location	Population	Percentage
Klickitat County	3,696	18.1%
Bingen	64	9.0%
Goldendale	583	17.1%
White Salmon	351	15.8%
		U.S Census, 2010

Table 16 provides Washington Office of Financial Management's forecast for Skamania County's population and growth in its aged population. While the total population is forecast to grow by 12.5% between 2010 and 2030, the population aged 65 and over is forecast to grow by 128.3%, from 1,747 or 15.8% of the County's population in 2010 to 3,989 or 32.1% of the population by 2030. Those aged 85 and over are forecast to grow by 147.0% between 2010 and 2030, from 151 to 373.

Skamania County	20:	10	20	20	20	30
<b>Total Population</b>	11,066	100%	11,548	100%	12,447	100%
65+ Years	1,596	14.4%	2,612	22.6%	3,616	29.1%
85+ Years	151	1.4%	237	2.1%	373	3.0%

Table 16: Forecast Growth in the Aging Population of Skamania County, 2010 to 2030

Washington State Office of Financial Management/2012 (through AAADSW)

Table 17 below provides Washington Office of Financial Management's forecast for Klickitat County's population and growth in its aged population. While the total population is forecast to grow by 5.5% between 2010 and 2030, the population aged 65 and over is forecast to grow by 97.4%, from 3,977 or 19.5% of the County's population in 2010 to 7,849 or 36.7% of the population by 2030. Those aged 85 and over are forecast to grow by 158.8% between 2010 and 2030, from 352 to 911.

Table 17: Forecast Growth in the aging population of Klickitat County, 2010 to 20130

		5 51 1				
Klickitat County	20	10	20	20	20	30
<b>Total Population</b>	20,318	100%	20,943	100%	21,430	100%
65+ Years	3,625	17.8%	5,739	27.4%	6,938	32.4%
85+ Years	352	1.7%	546	2.6%	911	4.3%

Washington State Office of Financial Management/2012 (through AAADSW)

# **Population below Poverty**

The portion of population living below the poverty level in Skamania County and Klickitat County are approximately 12.4 percent and 19.1 percent respectively. This compares to 13.8 percent of the U.S. population and 12.1 percent of the Washington state population living below the poverty level. Klickitat County has a significantly higher population living below the poverty level than the national or state average. The highest concentrations of population living below the poverty level are located in the cities. Klickitat County in particular has a high population living below the poverty level scattered throughout the county.

Table 18 and 19 demonstrates the 2010 population living below the poverty level for counties and incorporated cities in both Skamania and Klickitat County.

Location	Population	Percentage	
Skamania County	1,357	12.4%	
North Bonneville	18	2.1%	
Stevenson	281	16.8%	
	US Census, American Community Survey-2010		

#### Table 19: Klickitat County Population below Poverty

Location	Population	Percentage
Klickitat County	3,865	19.1%
Bingen	74	8.0%
Goldendale	767	22.6%
White Salmon	459	22.5%

US Census, American Community Survey-2010

# **Households with No Vehicle**

The portion of households with no vehicle in Skamania County and Klickitat County are approximately 4.1 percent and 3.0 percent respectively. This compares to 9.1 percent of the U.S. population and 6.7 percent of the Washington State households with no vehicle. With most essential services located some distance away and with limited transportation options, both Skamania and Klickitat Counties are very car-oriented and have few households with no vehicle. The highest concentrations of households with no vehicle are located in the cities, with Bingen and White Salmon having the highest number of households with no vehicle.

Table 20 and 21 demonstrates the 2010 households with no vehicle for counties and incorporated cities in both Skamania and Klickitat County.

Table 20: Skamania County Household with no Vehicle

Location	Households	Percentage
Skamania County	180	4.1%
North Bonneville	0	0.0%
Stevenson	96	13.5%
	US Conque Amo	ican Community Sympos 2010

US Census, American Community Survey-2010

	Table 21: Klickitat	Count	v Household	with no	Vehicle
--	---------------------	-------	-------------	---------	---------

Location	Households	Percentage	
Klickitat County	282	3.0%	
Bingen	44	14.1%	
Goldendale	125	7.8%	
White Salmon	155	17.2%	

US Census, American Community Survey-2010

### **Persons with Disability**

The portion of population with disabilities in Skamania County and Klickitat County are approximately 14.7 percent and 18.4 percent respectively. This compares to 11.9 percent of both the U.S. population and Washington State population living below the poverty level. Both Skamania and Klickitat County have a higher percentage of population with disability compared to the national and state average. The highest concentrations of those with disabilities are located in the cities. Klickitat County in particular has a high population scattered throughout the county with disability.

Table 22 and 23 demonstrates the 2010 population with a disability for counties and incorporated cities in both Skamania and Klickitat County.

#### Table 22: Skamania County Persons with Disability

	Persons with	
Location	Disability	Percentage
Skamania County	1,613	14.7%
North Bonneville	186	17.4%
Stevenson	244	16.7%
	110.0	

US Census, American Community Survey-2010

#### Table 23: Klickitat County Persons with Disability

	Persons with	
Location	Disability	Percentage
Klickitat County	3,744	18.4%
Bingen	108	11.4%
Goldendale	698	20.7%
White Salmon	389	18.9%
		- ,•

US Census, American Community Survey-2010

### **Common Origins**

Targeted population groups are located throughout the region, with the highest concentration occurring within incorporated cities and unincorporated communities. Origins where individuals begin their trip include cities, communities and rural areas.

### **Major Destinations**

Places to which targeted groups need to travel to within the Skamania and Klickitat County region include destinations summarized below:

#### **Hospital and Clinics**

Klickitat Valley Hospital and Clinics – Goldendale, WA

- Skyline Hospital White Salmon, WA
- Providence Hospital and Clinics Hood River, OR
- Mid-Columbia Medical Center and Clinics The Dalles, OR
- Northshore Medical Group Stevenson/White Salmon, WA
- One Community Health The Dalles, OR
- Comprehensive Mental Health White Salmon/Goldendale, WA
- Dialysis Hood River/The Dalles, OR
- VA and OHSU Portland, OR

#### Education

- Public Schools Located throughout the region
- Clark College Vancouver, WA/Carson, WA
- Columbia Gorge Community College The Dalles, OR
- WSU Vancouver Vancouver, WA

#### **Major Employers**

- Custom Interface Bingen, WA
- High Cascade Forest Carson, WA
- Insitu Stevenson/Bingen, WA
- Klickitat County Goldendale/White Salmon, WA
- Mt. Adams Wind River Work Center Carson, WA
- SDS Lumber Bingen, WA
- Skamania County Stevenson, WA
- Skamania Lodge Stevenson, WA
- Underwood Fruit Bingen, WA

#### **Social Services/Housing**

Klickitat Public Health – Goldendale/White Salmon, WA

- Klickitat County Senior Services Goldendale/White Salmon, WA
- Washington Gorge Action Program Bingen/Goldendale, WA
- DSHS Goldendale/White Salmon, WA
- Simcoe Manor Apartments Goldendale, WA
- Bethel Shalom Apartments White Salmon, WA
- Rock Creek Hegewald Center Stevenson, WA
- Hamilton Park Apartments North Bonneville, WA
- Mid-Columbia Center for Living Hood River, OR
- Rock Cove Assisted Living Stevenson, WA
- Food Banks Stevenson/Bingen/Goldendale, WA
- Foster Homes Located throughout the region
- Churches Located throughout the region

# **Existing Transportation Services**

Since the last Human Services Transportation Plan (2010) there has been little change in the types of transportation services provided in both Skamania and Klickitat Counties. With limited resources, social service providers, transit providers, and other agencies must work closely together to serve the targeted population groups.

This section lists the transportation providers in or near the Skamania County and Klickitat County area. While there are a few other non-profit and social service-related transportation services that serve a small segment of the population, there are limited transportation providers in the region. Many of the services such as Amtrak, Greyhound, C-TRAN, and Gorge TransLink Partners must often be accessed from a neighboring county, but serve a portion of the population within the region. These services provide an important link to the public transportation system network.

# **Description of Providers**

#### **Skamania County Senior Services**

Skamania County Senior Services is a county department established to meet a broad range of the needs of older residents of the county. It first began providing transportation to its clients in 1970. In 1990, transportation services were extended to Medicaid recipients. The dial-aride service was expanded to meet the needs of the general public in 1995 with receipt of funds from the Washington Department of Transportation. In 2004, the county began operation of a deviated fixed route service between Skamania County and Clark County (West End Transit Service). Beginning in 2014, Skamania Senior Services expanded the west end transit service to weekends through a Western Federal Lands grant.

In 2013, Skamania County provided a total of 19,981 trips (13,092 dial-aride and 6,889 Skamania to Clark transit route). Approximately one quarter of all trips are provided by volunteer drivers.

#### **Mount Adams Transportation Services**

Mount Adams Transportation Service is operated by Klickitat County Senior Services, a county department. Klickitat County Senior Services first began providing transportation to its clients in 1978. In 1988, transportation services were extended to Medicaid recipients. The dial-a-ride service was expanded to meet the needs of the general public in 1995 and became known as Mount Adams Transportation Services. Mt. Adams Transportation serves all areas of Klickitat County, and makes regular trips to The Dalles, Oregon and Hood River, Oregon.

Mount Adams Transportation Service is funded through state and federal grants, United Way grants, contracted services, and county support of inkind and solid waste revenues.

In 2013, Mt. Adams Transportation provided a total of 17,595 trips. Approximately 26% of all trips were provided by volunteer drivers.

## **Pupil Transportation**

Pupil Transportations refers to the transportation system that is utilized to transport students to and from school and school related activities. Generally each school district has buses and vans used to transport students.

The Human Services Council is a non-profit corporation established in 1957. The agency doesn't actually provide transportation rides, but coordinates the delivery of transportation services including medical trips. Trips are then scheduled through local providers such as Skamania Senior Services and Mount Adams Transportation Services.

## **Public/Private Providers**

There are also a number of small public or private providers that provide limited transportation services in the region. This would include agencies such as Catholic Community Services, tribal transportation, Veterans Transportation, private taxi companies, Blue Star Shuttle Services, private facility vans, and others.

#### **National Transportation Providers**

There are a number of national transportation providers that serve a segment of the region. This would include bus (Greyhound), train (Amtrak), and airplane (many carriers). Skamania County and Klickitat County patrons generally must travel out of the County to access these services. Greyhound travels along I-84 in Oregon and can be accessed in The Dalles, Hood River, or Portland. Amtrak travels along the Washington side of the Columbia River and can be accessed in Wishram, Bingen or Vancouver. For air travel the Portland International Airport is the nearest national airport.

#### **Gorge TransLink Providers**

Skamania and Klickitat Counties participate in Gorge TransLink, a group of transportation agencies in the Mid-Columbia River Gorge, whose purpose is to coordinate service and plan for linkage between the Columbia Gorge communities in Skamania, Klickitat, Hood River, Wasco, and Sherman counties.

#### **Other Transportation Services**

In addition to those services listed above, there are a number of other transportation services that are available to county residents or employers, such as Vanpool, RideshareOnline, and others. In addition, there are a number of park-n-ride facilities located in the region where people can meet to carpool.

# Accomplishments

Since the completion of the last Human Service Transportation Plan, many accomplishments have been made. There are many examples of ongoing coordination of transportation services and activities within the region. The following describes many of these accomplishments.

#### **Gorge TransLink**

Program accomplishments include the Columbia Gorge Transportation Summit, Gatekeeper Network Forum, a vanpool feasibility study; procurement of ITS solutions for Gorge TransLink providers; outreach and enhanced communication with partner agencies; grant and planning support; enhanced opportunities for transit connections between Gorge TransLink providers; and partnerships developed with employers to use ride matching tools to promote the use of transportation options among commuters in the Gorge.

#### Skamania County West End Transit (WET) Bus

In 2014, the Skamania County West End Transit (WET) bus began a new expanded weekend schedule. The seasonal expansion added four runs a day on Saturday and Sunday (spring to fall). The seasonal runs are paid for by a two-year grant from Western Federal Lands, with an emphasis on accessing federal lands

#### **Bingen/White Salmon to Hood River Service**

Mt. Adams Transportation provides three times a day service between Bingen/White Salmon, Washington to Hood River, Oregon. The service is provided on Monday, Wednesday, and Friday. The service provides access across the Hood River Bridge for pedestrians and bicyclists, which are not permitted on the bridge. As part of this service the Port of Hood River has purchased bicycle racks and is assisting with the advertisement of this service.

#### Technology

In the last few years, the region has made incremental investment in technology to enhance the operations of existing transportation services. This has included updated communication hardware, computer aided dispatch software, and other technology based improvements. These enhancements should lead to more efficient use of existing resources.

# **Planned Future Transportation Services in the Region**

The long-range transportation goals for the region depend on providing more and better public transit services. Moving to a region where numerous travel options are available and attractive will take a dramatic shift in how we invest in public transportation. Numerous service changes and facility improvements are envisioned in the long-range plan to provide better local service and to support future connections to neighboring counties.

The 2014 Regional Transportation Plan describes the regional transportation service and provides a strategy for future public transit improvements. These regional strategies include:

- Maintain and preserve the existing transportation system.
- Support transit system improvements.
- Support transportation demand management (TDM) and transportation system management (TSM) strategies to maximize the efficiency of the existing transportation system.

# **Needs Gaps and Analysis**

This section of the Human Services Transportation Plan examines the unmet need for transportation services in Skamania and Klickitat Counties. The analysis addresses not only the demand for service among the transit disadvantaged population, but also among members of the general public.

Analysis of the need for public transportation services was based on both input from service providers and the public, and examination of the demographics and existing service. This resulted in the identification of service gaps.

#### **Existing Service Coverage**

All of Skamania County and Klickitat County are covered by general public transit service. Skamania County Senior Services and Mt. Adams Transportation Services are county departments and provide public transit service throughout their respective county. Due to long-distance and remote access both counties have areas that are difficult to serve. Often these agencies must rely on volunteer drivers to serve some of these difficult to reach areas.

#### **Identified Issues**

Through the stakeholder and public outreach process the following issues were identified:

- Access to pharmacies accepting Medicaid in Goldendale and outlying Klickitat County
- Veterans transportation coordination
- Transportation to employment and educational opportunities
- Affordable transit fares
- Unaware of existing services
- Youth transportation
- Access to neighboring counties
- Limited Medicaid eligibility (some trips not covered)
- Transit need is greater than available service
- Rural land use pattern (dispersed locations)
- Transportation cost increases and limited funding available

# The major unmet needs are:

- A mobility manager is needed to help transit disadvantage populations plan and organize individual trips.
- More volunteer drivers to provide additional services.
- Additional Public Transit Service: Additional morning, evening, and weekend service.
- Transit service for education and employment needs.
- Expanded transportation service for youth.
- Regular public transit service to neighboring counties
- Additional transit facilities (Park-n-Rides, shelters, benches, etc.).
- Additional education, outreach, and training about public transportation and mobility opportunities.

 Additional use of intelligent transportation solutions to improve the efficiency of existing public transit service.

# Technology

The application of advanced technologies can assist transit providers by making their operations more efficient, safe, and attractive. The barriers to implementing ITS solutions in rural areas are cost and staff availability to implement solutions. Currently, there is limited use of advanced technologies among the transit providers in the Skamania Region. The following ITS solutions could be considered for implementation by providers in the Skamania County region:

- Computer Aided Dispatch (CAD). Automated or computer-assisted reservations, scheduling, dispatching, and billing systems can streamline the trip reservations process, improve the efficiency of vehicle schedules, enhance the capability of dispatchers, and upgrade the tracking and reporting of customer and trip data.
- Automatic Vehicle Location (AVL). AVL technology uses Global Positioning System (GPS) capabilities to identify the location of vehicles in real time.
- Mobile Data Terminals (MDT). MDT provides a means for dispatchers and drivers to exchange information about schedules, trips, passengers, or vehicles electronically, which can improve the accuracy of information, as well as reduce the need for voice communications.
- Call Center. A region-wide telephone call center would have access to databases that include information about transportation options in the region. A customer can call and receive assistance from a live customer service representative.
- Internet based Scheduling. Internet based scheduling capability where a customer can schedule, confirm, and cancel their own trips without ever talking to the transportation provider.
- Smart Cards. Smart cards can be programmed to collect, store, and provide information about an individual customer. Smart Cards can be used to cover a variety of programs.

# **Coordinated Approach to a Regional Challenge**

The Human Service Transportation Plan for Skamania County outlines a range of strategies that address the public transportation needs of those with disabilities, low-income, and elderly populations. Strategies were structured to implement the goals of the Human Services Transportation Plan, but will depend on a significant amount of coordination between transportation providers, human and social services, and community agencies.

The coordinated approach offers a key advantage over single-agency approaches. In that transit, human, and social service agencies will all benefit from cooperative strategies that assist disabled, low-income, and elderly to pursue activities and services. All stakeholders will benefit from more information sharing, including development of solutions to the transportation needs of the entire area, as well as the needs of target population. In addition, the program is more likely to succeed through multiple agencies working towards a common goal.

# **Strategies to Address Regional Needs**

This section identifies a number of strategies that address the area-wide needs focused on helping disabled, low-income, and elderly travel to needed services and activities. Based on the strategies identified in this plan, local agencies will cooperatively develop projects to meet identified transportation needs.

## **Maintain Existing Transit Service**

Maintaining both existing dial-a-ride and deviated fixed route service for the general public and disadvantage populations is the region's top priority. This service is essential to the transit dependent and identified population groups. The West End Transit Service should be maintained and return to three round trips per day (morning, midday, evening)

## **Replace and Expand Transit Fleet**

Replacement and expansion of transit fleet is needed to maintain existing service.

#### Intelligent Transportation Systems

The application of advanced technologies can assist transit providers by making their operations more efficient, safe, and attractive. Types of systems include computer aided dispatch, automatic vehicle location, and traveler information system.

#### Gorge TransLink

Continue to work with other Mid-Columbia transit providers to improve efficiencies and link systems. This will require the continuation of a Gorge TransLink Mobility Manager to lead the Gorge TransLink effort.

#### **Mobility Manager**

A mobility manager would help identify community transportation options and work with community partners to coordinate individual transportation solutions for those with disabilities, low-income, and elderly populations.

#### **Volunteer Drivers**

Given the dispersed population, many trips could be more efficiently and cost-effectively served by volunteer drivers. There is a continual need to recruit and train additional drivers to support local and inter-county transportation services.

#### **Stevenson to Hood River Route**

The Stakeholders and a transit survey have identified Hood River as a major regional destination for needed services. A deviated route service connecting with Stevenson, Bingen, White Salmon and Hood River would provide significant mobility to disabled, elderly, low-income, and general populations.

#### **Additional Transit Service and Hours**

To give the elderly and disabled more mobility to meet needs, additional dial-a-ride service is needed. This additional service will provide additional opportunities for those that depend on transit. This additional in-county demand-responsive service would include additional service during weekdays and weekends.

#### **Transit Facilities and Amenities**

Additional park-and-rides, transit shelters, and other amenities would attract additional riders to the existing system and provide more visibility to public transit services.

#### **Outreach and Education**

Expanded outreach and education is needed to inform the public of the mobility options that are provided in the region. This may include everything from a program to educate potential transit riders how to use public transit to improved advertising and Web page. Responses to the Human Services Council's 2014 transportation survey indicated that a significant portion of the population is unaware of the services that are available.

#### **Targeted Employment, Education, and Youth Service**

Programs and services should be developed to provide transportation options for employment, education, and youth. This could include an after school youth bus, van pool program, and more.

## **Inter-County Transit Routes**

Additional deviated fixed route service between counties is needed to improve mobility for disabled, elderly, low-income, and general populations. Such service could also be designed to meet employment and educational needs.

## **Goldendale Pharmacy Access**

Develop a pharmacy access transit service for Medicaid patients who are released from the Klickitat Valley Hospital outside of normal Mt. Adams Transportation service hours.

Figure 9: Skamania County Map

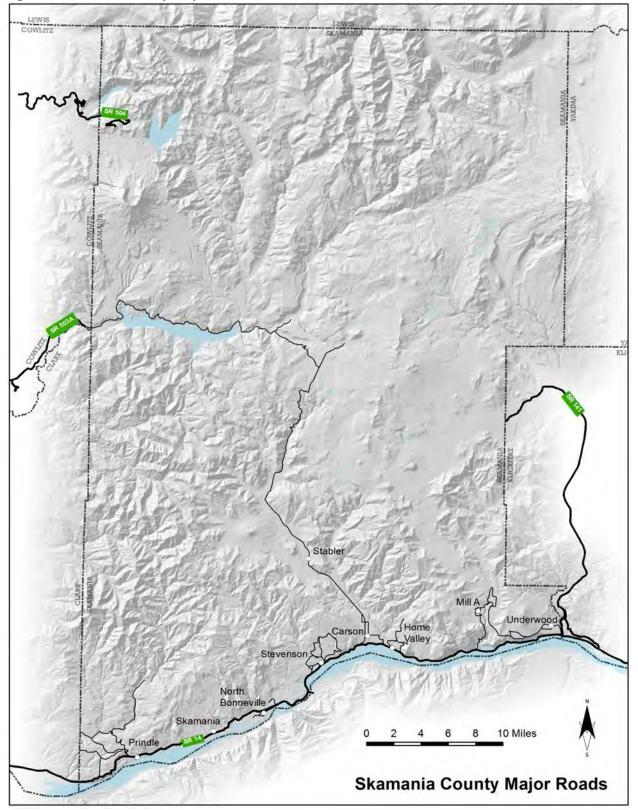
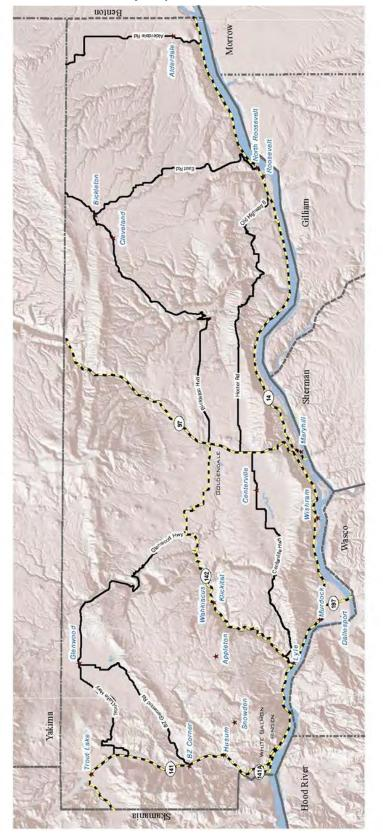



Figure 10: Klickitat County Map





# Appendices

# Appendix A Stakeholder and Public Outreach

# **Stakeholder Outreach**

At the outset of the Human Services Transportation Plan development, RTC reached out to stakeholders by e-mail or telephone to invite participation in the development process for the Human Services Transportation Plan. Over 80 stakeholders were contacted in the three County region. Chapter 2 and 3 discuss the range of stakeholders that were contacted.

# **Meeting Summaries**

# **RTC Board of Directors**

RTC Board of Directors meets every month with citizen comment time at each meeting.

Attendance: Board comprised of 14 RTC Directors and 15 State Legislators and audience of between 20 and 40 citizens.

Included updates on the development of the Human Services Transportation Plan with Clark County partner agencies (WSDOT, C-TRAN, Clark County, cities of Clark County, Human Services Council, Port districts, Metro and Oregon Department of Transportation). HSTP presentations were provided in October 2013, September 2014 and November 2014.

# **Regional Transportation Advisory Committee (Clark County)**

Committee meets every month

## Attendance: 20 - 25

Included updates on the development of the Human Services Transportation Plan with Clark County partner agencies (WSDOT, C-TRAN, Clark County, cities of Clark County, Human Services Council, Port districts, Metro and Oregon Department of Transportation). HSTP updates were provided in September 2013, January, June, August and October 2014.

## **Skamania County Transportation Policy Committee**

Committee meets every other month

## Attendance: 6-10

 Included updates on the development of the Human Services Transportation Plan with Skamania County partner Agencies (WSDOT, Skamania County, City of Stevenson, Port of Skamania, and City of North Bonneville).

## **Klickitat County Transportation Policy Committee**

Committee meets every other month

## Attendance: 6-10

 Included update on the development of the Human Services Transportation Plan with Klickitat County Partners (WSDOT, Klickitat County, Port of Klickitat, City of White Salmon, City of Bingen, City of Goldendale).

## Accessible Transportation Coalition Initiative (ATCI)

Since its inception with an Easter Seals initiative in October 2011, the Coalition has met, on average, about 5 times a year. In the past year, meetings were held on September 27, October 10, and December 10, 2013 and January 9, March 24, April 24, May 15, June 24, August 11, and October 23, 2014 to work on HSTP update.

Attendance: averages about 12 from a diverse range of stakeholders from the region covered by the Human Services Council including Clark, Skamania, Klickitat, Cowlitz and Wahkiakum counties. Major themes discussed:

- Special transportation needs to be documented in the updated HSTP.
- Use of evolving and enhanced technology for dispatching, wayfinding etc.
- Taking services out to the special needs populations.
- Coordination between agencies.
- Veterans transportation needs.
- Database of formal and informal transportation services.
- "1-Call, 1 Click" transportation center.

# **Clark County Commission on Aging, Work Session**

May 20, 2014 @ 3:30 PM

Attendance: 8, publicized on Clark County's website

Major Issues Identified:

- Transportation important for seniors to get to services and to avoid social isolation.
- Need to improve sidewalks for safety and for access to transit.
- Support for C-TRAN's travel trainer program.
- Support for volunteer driver programs.
- Discussion of difficulties of providing transportation for rural residents.

# **C-TRAN Citizens' Advisory Committee**

June 6, 2014 @ 5:30 PM,

Attendance: <u>15 CAC Members</u> and 4 C-TRAN staff, publicized on C-TRAN's website.

Major Issues Identified:

- It is important to understand there are people with special transportation needs in the community who are unable to drive themselves. They are dependent on transit and special transportation services.
- Later bus service to areas throughout Clark County e.g. Special Olympics participants cannot get home using fixed route transit.
- Shorten the wait time for C-VAN passengers.
- Bring more transportation to rural areas.
- Make it easier to open doors to business.

## White Salmon Open House – Pioneer Center

August 6, 2014 @ 4 PM

Attendance: 10

Major Issues Identified:

- Maintain existing Mt. Adams Transportation Services.
- Need for additional Mt. Adams service (longer hours, weekend).
- Need for mobility manager to help people plan individual trips.
- Need for youth transportation.
- Need for employment and education transportation services.
- Fixed route service to Hood River, OR.

## Goldendale Open House – Goldendale Library

August 7, 2014 @ 4 PM

## Attendance: 9

Major Issues Identified:

- Maintain existing Mt. Adams Transportation Services.
- Need for additional Mt. Adams service (longer hours, weekend).
- Need for mobility manager to help people plan individual trips.

- Goldendale does not have a pharmacy that accepts Medicaid payment. Nearest pharmacy is The Dalles, OR. Although, Mt. Adams makes regular trips to The Dalles on weekdays, this creates a major problem on weekends when a patient is released from the hospital.
- Need for employment and education transportation services.

## Stevenson Open House – Stevenson Rock Creek Center

August 15, 2014 @ 11:30 AM

Attendance: 37

Major Issues Identified:

- Maintain and expand existing Skamania County Senior Services transportation services.
- Need to expand service to Vancouver with additional trips each day. At a minimum restore mid-day trip.
- Medicare transportation reimbursement system is cumbersome.

Gorge Action Committee – White Salmon Pioneer Center

Group meets monthly

Attendance: 14

 Included updates and discussion on the Human Services Transportation Plan with Columbia River Gorge Human Service Agency partners.

# **Press Releases**

# White Salmon Enterprise 7/31/14 Coordinated Human Services Transportation Plan Open House

You are invited to share your thoughts about the Coordinated Human Service Transportation Plan for Klickitat County. This plan focuses on the unmet transportation needs of older adults, individuals with disabilities, and persons with low income. The plan also guides the regions prioritization process for public transit funds. Please attend the Open House or go to www.rtc.wa.gov/programs/hstp/update/ to share your thoughts:

Wednesday, August 6, 2014 @ 4-5 p.m. Pioneer Center 501 NE Washington St. White Salmon, WA

# Goldendale Sentinel 7/30/14 Coordinated Human Services Transportation Plan Open House

You are invited to share your thoughts about the Coordinated Human Service Transportation Plan for Klickitat County. This plan focuses on the unmet transportation needs of older adults, individuals with disabilities, and persons with low income. The plan also guides the regions prioritization process for public transit funds. Please attend the Open House or go to www.rtc.wa.gov/programs/hstp/update/ to share your thoughts:

Thursday, August 7, 2014 @ 4-5 p.m. Goldendale Library-Camplan Room 131 W. Burgen St. Goldendale, WA

# Skamania County Pioneer 8/6/14 Coordinated Human Services Transportation Plan Open House

You are invited to share your thoughts about the Coordinated Human Service Transportation Plan for Skamania County. This plan focuses on the unmet transportation needs of older adults, individuals with disabilities, and persons with low income. The plan also guides the regions prioritization process for public transit funds. Please attend the Open House or go to www.rtc.wa.gov/programs/hstp/update/ to share your thoughts:

Friday, August 15, 2014 @ 11:30 a.m. Rock Creek Center 710 SW Rock Creek Dr. Stevenson, WA

# Press Release, September 3, 2014 Transportation Open House: RTC to Co-Host Open House, September 8

Southwest Washington Regional Transportation Council (RTC) and the Washington State Transportation Commission (WSTC) will co-host a transportation Open House on Monday, September 8, 2014, from 4:30 p.m.

to 7:30 p.m., in the Columbia Room at the Vancouver Downtown Library, 901 C Street, Vancouver. The September 8 open house will showcase draft updates to RTC's transportation plans including the long-range Regional Transportation Plan, the region's Human Services Transportation Plan and Transportation Improvement Program, as well as a draft of the statewide, long-range Washington Transportation Plan 2035.

Each of the transportation plans are designed to chart the course for how the transportation system will change and grow over the next 20 years. The region's Transportation Improvement Program includes projects to be implemented in the next four years.

Public comment on RTC's plans is always welcome. Attend the open house and speak with local staff and WSTC Commissioners to share your thoughts and feedback.

# Press Release, September 30, 2014 RTC Seeking Public Comments on Draft Human Services Transportation Plan for Clark, Skamania, and Klickitat Counties

Vancouver, Washington - Southwest Washington Regional Transportation Council (RTC) is seeking public comment on its draft Human Services Transportation Plan. The intent of the federally-required Human Services Transportation Plan is to identify the special transportation needs of people with disabilities, low income, the young and elderly and those in rural locations who cannot provide transportation for themselves.

The formal public comment and review period will run from October 1, 2014, through November 4, 2014. Written comments received by October 27th will be included in the packet for the November meeting of the RTC Board of Directors. Comments can also be made in person at the 4:00 p.m. November 4, 2014, RTC Board meeting at 1300 Franklin Street, 6th Floor Training Room, Vancouver, Washington.

The draft Human Services Transportation Plan is available for review online at http://www.rtc.wa.gov/programs/hstp/. Review copies are also available at RTC's office, 1300 Franklin St, 4th Floor, Vancouver, Washington.

- How to make a comment:
  - Use our online feedback form
  - U.S. Mail to RTC's mailing address
  - Phone 360-397-6067
  - In person at the November RTC Board meeting

# **RTC Website**

# **RTC's Human Service Transportation Plan Web Page**

RTC provided project back ground and information on the Human Service Transportation Plan development through RTC's web site at <u>http://www.rtc.wa.gov/programs/hstp/</u>.

# Appendix B Surveys

# Human Services Council Survey – Clark County

# **Clark County All Data**

- Number of Respondents in Clark County- 333 Responses
- Male/Female Split-
  - Female- 162 (49%)
  - o Male- 150 (45%)
- Average Age Group or Percentage by Age Groups

13-17: 17 Responses (5%) 43-52: 21 Responses (6%)

18-22: 76 Responses (23%) 53-64: 43 Responses (13%)

23-30: 45 Responses (14%) 65+: 62 Responses (19%)

31-42: 47 Responses (14%)

- Mobility Status
  - o Ambulatory- 267 (80%)
  - Ambulatory w/ Assistance- 25 (8%)
  - o Non Ambulatory- 10 (3%)
- Geographic Response
  - o North County (Ridgefield, La Center)- 14 Responses
  - Vancouver & Vicinity (Orchards, Salmon Creek, Hazel Dell)- 267 Responses
  - Southeast County (Camas, Washougal)- 10 Responses
  - East County (Amboy, Yacolt, Battle Ground, Brush Prairie)- 21 Responses
- Transportation Services Used:
  - Personal Vehicle- 193 Responses (58%)
  - C-Tran- 153 Responses (46%)
  - Carpooling/Vanpooling- 104 Responses (31%)
  - TriMet- 48 Responses (14%)
  - C-Van- 29 Responses (9%)
  - Amtrak- 16 Responses (5%)
  - Community Resources- 13 Responses (4%)
  - Greyhound- 6 Responses (2%)
- Major Trip Purposes (shopping, work, medical, etc.)

- Shopping-
- Medical-
- Special Events-
- o Work-
- o Banking-
- o Social/Entertainment-
- Top Challenges
  - Service Schedule is Inconvenient- 82 Responses (25%)
  - Cost of Public Transportation is Too High- 60 Responses (18%)
  - o Do Not Feel Comfortable on Transit- 60 Responses (18%)
  - o Do Not Know Available Options- 48 Responses (14%)
  - No Transportation in Area- 39 Responses (12%)
  - o Blanks- 27 Responses (8%)
  - No Problems- 22 Responses (7%)
  - Cannot Travel to Bus Stop- 13 Responses (4%)
- Percentage That Have Missed a Trip Because of Lack of Transportation
  - Yes- 102 (31%)
  - o No- 215 (65%)

# Clark County Snapshot Age 53+

- Number of Senior Respondents (53+) in Clark County- 41
- Male/Female Split-

0

- Male- 26 (63%)
  - 23 Males in 53-64
  - 3 Males in 65+
  - Female- 15 (37%)
    - 13 Females in 53-64
  - 2 Females in 65+
- Mobility Status Breakdown
  - Ambulatory- 32 Respondents (78%)
  - Ambulatory with Assistance- 4 Respondents (10%)
- Geographic Response
  - Vancouver-27 Respondents (65%)
  - Hazel Dell- 4 Respondents (10%)
  - Orchards- 3 Respondents (7%)
  - Battle Ground- 2 Respondents
  - Camas- 1 Respondent
  - La Center- 1 Respondent
  - Ridgefield- 1 Respondent
  - Salmon Creek- 1 Respondent
- Types of Transportation:
  - C-TRAN- 23 Respondents (56%)

- Personal Vehicle- 23 Respondents (56%)
- TriMet- 8 Respondents (20%)
- o Carpooling/Ridesharing- 8 Respondents (20%)
- C-Van- 3 (7%)
- Major Trip Purposes (shopping, work, medical, etc.)
  - Medical- 44 Responses (Vancouver, Salmon Creek)
  - Shopping- 41 Responses (Vancouver)
  - Work- 39 Responses (Vancouver)
  - Special Events- 20 Responses
  - Social/Entertainment- 30 Responses (Vancouver, Salmon Creek)
  - o Banking- 9 Responses
- Top Locations Traveled
  - Vancouver- 74 Responses
  - Salmon Creek- 40 Responses
  - o Portland- 38 Responses
  - Hazel Dell- 28 Responses
  - o Battle Ground- 15 Responses
  - Woodland- 9 Responses
- Top Challenges
  - Service Schedule is Not Convenient- 16 Respondents (39%)
  - Cost of Transit Too High- 12 (29%)
  - I Don't Know the Available Transportation Options- 9 Respondents (22%)
  - o Do Not Feel Comfortable- 8 Respondents (20%)
  - No Problems- 5 Respondents (12%)
  - No Transportation Service in Area- 4 Respondents (10%)
- Percentage That Have Missed a Trip Because of Lack of Transportation
  - Yes- 14 Respondents (34%)
  - o No- 27 Respondents (66%)

# Human Services Council Survey – Skamania County

# Skamania County All Data

- Number of Respondents in Skamania County- 86
- Male/Female Split-
  - Male- 27 Respondents (33%)
  - Female- 56 Respondents (67%)
- Average Age Group or Percentage by Age Groups
  - o 22-30: 10 Respondents (12%)
  - o 31-42: 16 Respondents (19%)
  - o 43-52: 17 Respondents (20%)
  - o 53-64: 20 Respondents (24%)
  - 65+: 20 Respondents (24%)
- Mobility Status Breakdown
  - Ambulatory- 70 Respondents (90%)
  - Ambulatory with Assistance- 5 Respondents (6%)
  - Non-Ambulatory- 3 Respondents (4%)
- Geographic Response
  - o SR 14 Corridor West of Carson- 45 Respondents (52%)
  - Wind River Highway & East SR 14- 38 Respondents (44%)
- Percentage that use Skamania County Public Transit- 25 Respondents (16%)
- Major Trip Purposes (shopping, work, medical, etc.)
  - Shopping- 166 Responses
  - Medical- 111 Responses
  - Work- 55 Responses
  - Special Events- 46 Responses
  - Social/Entertainment- 44 Responses
  - Banking- 35 Responses
- Top Challenges
  - Service Schedule is Not Convenient- 29 Responses (29%)
  - No Problems- 18 Responses (18%)
    - 44% Respondents were Seniors (65+)
    - 22% Respondents were 53-64
  - No Transportation Service in Area- 18 Responses (18%)
    - Stevenson & North Bonneville- 11/21 (52%)
    - Carson/Wind River Highway- 10/21 (48%)
  - I Don't Know the Available Transportation Options- 16 Responses (16%)
    - About half & half throughout the county.
- Percentage That Have Missed a Trip Because of Lack of Transportation
  - Yes- 29 Respondents (37%)

• No- 49 Respondents (63%)

# Skamania County Snapshot Age 53+

- Number of 53+ Respondents in Skamania County- 40
- Male/Female Split
  - o Female- 30 (75%)
  - Male- 10 (25%)
- Mobility Status
  - Ambulatory- 31 (78%)
  - Ambulatory w/ Assistance- 3 (8%)
  - Non Ambulatory- 2 (5%)
  - $\circ$  No response- 4 (10%)
- Geographic Response
  - SR-14 Corridor (Washougal/West County, Skamania, North Bonneville, Stevenson)- 23 (58%)
  - Wind River Highway (Carson, Mill A, Stabler) 14 (35%)
  - No Response 3 (8%)
- Services Used
  - Personal Vehicle- 37 (93%)
  - o Carpool/Vanpool- 14 (35%)
  - Skamania County Public Transit (Senior Services Bus)- 7 (18%)
  - o TriMet-7 (18%)
  - o C-Tran- 4 (10%)
  - Community Resources (Church bus, or community center van)-1 (3%)
  - o DAV Van-1 (3%)
  - DAV Van-medical-1 (3%)
  - CAT (Columbia Area Transit)- 1 (3%)
  - No Response- 1 (3%)
- Major Trip Purposes (shopping, work, medical, etc.)
  - Shopping- 68 Total Responses
    - Top Destinations: (Stevenson-16, Hood River-16, Portland-16, Vancouver-14)
  - o Medical- 48 Total Responses
    - Top Destinations: (Hood River-11, Portland-10, Stevenson-8, White Salmon-8)
  - Special Events- 24 Total Responses
    - Top Destinations: (Stevenson-11, Vancouver-4)
  - Work- 22 Total Responses
    - Top Destinations: (Stevenson-9, Hood River-5)
  - o Banking- 26 Total Responses
    - Top Destinations: (Stevenson-12)
  - Social/Entertainment- 38 Total Responses

- Top Destinations: (Stevenson- 11, Vancouver-6, In-Town- 6)
- Other- 13 (Stevenson- 5)
- Top Challenges
  - Service Schedule is Inconvenient: 13 (33%)
  - No Response: 12 (30%)
  - Don't Know Transportation Options: 9 (23%)
  - No Transportation in Area: 7 (18%)
  - No Problems: 4 (10%)
  - Do Not Feel Comfortable on Public Transit: 4 (10%)
- Missed Trip Because Lack of Transportation
  - o No- 27 (68%)
  - o Yes- 8 (20%)
  - No Response- 5 (13%)

# Human Services Council Survey –Klickitat County

# **Klickitat County All Data**

- Number of Respondents in Klickitat County- 192
- Male/Female Split
  - o 76% Female
  - 24% Male
- Average Age Group or Percentage by Age Groups
  - 13-17: 1%
     43-52: 15%

     18-22: 4%
     53-64: 18%

     23-30: 16%
     65+: 24%
  - 31-42: 22%
  - Non-Ambulatory
    - Ambulatory- 90%
    - o Ambulatory w/ Assistance- 5%
    - Non Ambulatory- 6%
- Geographic response (West, Central, East)
  - o West- 69 (36%)
  - o Central- 104 (54%)
    - \*Using KCSS/Mt. Adams Transportation Definitions
  - East-1 (1%)
  - o Blank- 9 (5%)
  - Other Counties- 8 (4%)
- Percentage that use Mt. Adams Transportation Services- 37 Respondents (15%)
- Major Trip Purposes (shopping, work, medical, etc.)
  - Shopping- 334
    - o Medical- 254
    - Special Events- 124
    - o Work- 115
    - o Banking- 108
    - Social/Entertainment- 32
- Top Challenges
  - No Transportation in Area: 60 (28%)
    - 31-42 year olds/ 14 Respondents/ 23%
    - 43-52 year olds/ 13 Respondents/ 21%
  - No Problems: 57 (27%)
    - 65+/ 21 Respondents/37%
    - 31-42 year olds/ 12 Respondents/ 21%
  - Don't Know Transportation Options: 39 (18%)
  - Service Schedule is Inconvenient: 21 (9%)
  - Do Not Feel Comfortable on Public Transit: 17 (8%)

• Percentage That Have Missed a Trip Because of Lack of Transportation- 59 (32%)

# Klickitat County Snapshot Age 53+

- Number of 53+ Respondents in Klickitat County- 73 Responses
  - Male/Female Split
    - Female- 43 Responses (59%)
    - Male- 19 Responses (26%)
- Mobility Status

0

- Ambulatory- 50 Responses (68%)
- Ambulatory w/ Assistance- 4 Responses (5%)
- Non Ambulatory- 6 Responses (8%)
- Geographic response (West, Central, East)
  - West (Appleton, BZ Corners, Glenwood, Trout Lake, White Salmon/Bingen) – 32 Reponses (44%)
  - Central (Centerville, Dallesport, Goldendale, Klickitat, Lyle, Murdock)-32 Responses (44%)
    - \*Using KCSS/Mt. Adams Transportation Definitions
  - East (Roosevelt)- 1 Response (1%)
  - Blank- 3 Responses (4%)
  - Other Counties- 4 Responses (5%)
- Services Used- 73 Responses Total
  - Personal Vehicle- 55 Responses (75%)
  - Mt. Adams Transportation- 22 Responses (30%)
  - Carpooling/Vanpooling- 15 Responses (21%)
- Major Trip Purposes (shopping, work, medical, etc.)
  - Shopping- 118 Total Responses
    - Top Destinations: The Dalles-32, Hood River-31, White Salmon-22
    - Secondary Destinations: Goldendale-15, Portland-8, Yakima-6
  - Medical- 90 Total Responses
    - Top Destinations- The Dalles-19, Hood River-17, White Salmon/Bingen-17
    - Portland-12, Goldendal-11, Vancouver-10
    - Social/Entertainment- 29 Total Responses
      - Top Destinations: The Dalles-7, Hood River-6, Goldendale-5
  - Special Events- 29 Total Responses
    - Top Destinations: Goldendale-9, Portland-7, The Dalles-5
  - Banking- 29 Total Responses

- Top Destinations: White Salmon/Bingen-18, The Dalles-6
- o Work- 22 Responses
  - Top Destinations: White Salmon/Bingen-6, Hood River-5
- Top Challenges
  - No Transportation in Area: 18 Responses
  - o Don't Know Transportation Options: 16 Responses
  - o Blank: 14 Responses
  - No Problems: 11 Responses
  - o Service Schedule is Inconvenient: 8 Responses
  - Cannot Travel to Bus/Van Stop: 5 Responses
  - o Cost of Public Transit is Too High- 4 Responses
  - Do Not Feel Comfortable on Public Transit: 3 Responses
- Missed Trip Because Lack of Transportation
  - o Yes- 14 (19%)
  - o No- 57 (78%)

# Free Clinic of Southwest Washington Surveys

The Free Clinic of Southwest Washington regularly surveys clients and in three recent surveys asked questions on how clients reached appointments:

- 2012 Dental Patient Survey
  - Car: 66
  - Bus: 8
  - Walked: 2
  - Other: 4 (got a ride from a friend)
- 2012 Medical Patient Survey
  - Car: 87
  - Bus: 8
  - Walked: 4
  - Other: 1 (motorcycle)
- 2014 WSU Patient Survey (a project for a statistics class)
  - Car: 90
  - Bus: 11
  - Walked: 10
  - Other: 4 (taxi, carpool)

# Appendix C Plan Comments

Date	Agency	Comment	Staff Response
09/10/14	Klickitat County Senior Advisory Board	Need for Volunteer Coordinator	Plan identifies the need for a Mobility Manager that could organize volunteer drivers and transportation for Seniors
9/11/14	Trout Lake Care	Need for Volunteer Coordinator	Plan identifies the need for a Mobility Manager that could organize volunteer drivers and transportation for Seniors
9/16/14	Nick Ford, Human Services Council	Shared feedback from a 9/8/14 discussion with the residents of Smith Towers, in downtown Vancouver, about their transportation needs. Residents largely agreed with the HSC survey results that service schedules are not convenient e.g. residents expressed problems with the distance/transfers required to get from downtown Vancouver to Salmon Creek. Medical facilities such as the Legacy Salmon Creek Hospital and clinics along Highway 99, 20th Avenue, and 134th & 139th Streets. Many residents use the #3 bus and would like if it ran longer for connections with the later routes around town or possibly have another later route come closer to Smith Towers. Overall, the residents of Smith Towers said C- Tran met their basic needs but driving helps to maintain quality of life and social interaction.	Comments forwarded to C-TRAN staff
9/16/14	Nick Ford, Human Services Council	Shared feedback from a 9/16/14 discussion with the residents of Columbia House, Vancouver, about their transportation needs. Access to the apartment complex is difficult	Comments shared with C-TRAN staff and Vancouver staff

9/22/14	Area Agency on	because of the steep driveway on either side. Access to transit (#2 bus route) is important to the residents so sidewalks need to be provided and maintained for pedestrians and wheelchair users to allow the senior population to remain independent and mobile. Access to the east side of Vancouver using the #37/38 Mill Plain bus route and connections from Fisher's Landing takes time. Express routes should be considered. Residents expressed need for continued, convenient, well- connected transit service to places such as Walgreens, Jantzen Beach, the Vancouver Veterans Administration Campus and Vancouver Mall. Need for Volunteer Coordinator	Plan identifies the
, ,	Aging & Disabilities of Southwest Washington		need for a Mobility Manager that could organize volunteer drivers and transportation for seniors
9/29/14	Washington State Department of Transportation	Edits to draft Skamania and Klickitat Chapter	Edits were incorporated into Plan
9/29/14	Area Agency on Aging & Disabilities of Southwest Washington (WSDOT)	Incorporate OFM projection for older populations	Incorporated into Plan
10/03/14	Human Services Council (HSC)	Provided additional data from the HSC survey	Incorporated into Appendix
10/03/14	Klickitat County Senior Services	Requested Skamania and Klickitat data tables be separated and other edits to document	Changes were incorporated into Plan
10/23/14	Accessible Transportation Coalition Initiative (ATCI)	General edits	Edits were incorporated into Plan